FPUP# 07-066E P 07 CP 02941

U.S. DEPARTMENT OF HOMELAND SECURITY Federal Emergency Management Agency

ELEVATION CERTIFICATE

OMB No. 1660-0008 Expires March 31, 2012

Important: Read the instructions on pages 1-9. National Flood Insurance Program **SECTION A - PROPERTY INFORMATION** For Insurance Company Use: A1. Building Owner's Name OCHOA & VASQUEZ Policy Number A2. Building Street Address (including Apt., Unit, Suite, and/or Bldg. No.) or P.O. Route and Box No. Company NAIC Number 3040 W VIA SANTA DOROTEA (south location on lot) State City TUCSON 85746 AZ A3. Property Description (Lot and Block Numbers, Tax Parcel Number, Legal Description, etc.) Township 15S Range 13E Section 20 SAN XAVIER ESTATES LOT 10 Tax Code 138-29-0140 A4. Building Use (e.g., Residential, Non-Residential, Addition, Accessory, etc.) Residential: Manufactured Home Horizontal Datum: NAD 1927 X NAD 1983 A5. Latitude/Longitude: Lat. 32.111227 Long. -111.032079 A6. Attach at least 2 photographs of the building if the Certificate is being used to obtain flood insurance. A7. Building Diagram Number 5 A9. For a building with an attached garage: A8. For a building with a crawlspace or enclosure(s): NA N/A a) Square footage of crawlspace or enclosure(s) sa ft a) Square footage of attached garage sa ft No. of permanent flood openings in the attached garage b) No. of permanent flood openings in the crawlspace or enclosure(s) within 1.0 foot above adjacent grade within 1.0 foot above adjacent grade Total net area of flood openings in A9.b N/A Total net area of flood openings in A8.b sq in d) Engineered flood openings? Yes d) Engineered flood openings? Yes SECTION B - FLOOD INSURANCE RATE MAP (FIRM) INFORMATION B2. County Name B3. State **B1. NFIP Community Name & Community Number Pima County** AZ 7 Pima County / 040073 B4. Map/Panel Number **B5** Suffix B6. FIRM Index **B7. FIRM Panel** B8. Flood B9. Base Flood Elevation(s) (Zone Effective/Revised Date AO, use base flood depth) Date Zone(s) 04019C 2810 2/8/99 6-16-11 A Indicate the source of the Base Flood Elevation (BFE) data or base flood depth entered in Item 89.

FIS Profile FIRM Community Determined Other (Describe) MISSION WASH SPECIAL WASH #40 B10. Other (Describe) Highest Adj. Nat. Grade (=100 ft) NAVD 1988 B11. Indicate elevation datum used for BFE in Item B9: NGVD 1929 SECTION C - BUILDING ELEVATION INFORMATION (SURVEY REQUIRED) Finished Construction Building elevations are based on: ■ Construction Drawings* ☐ Building Under Construction* 'A new Elevation Certificate will be required when construction of the building is complete. C2. Elevations - Zones A1-A30, AE, AH, A (with BFE), VE, V1-V30, V (with BFE), AR, AR/A, AR/AE, AR/A1-A30, AR/AH, AR/AO. Complete Items C2.e-h below according to the building diagram specified in Item A7. Use the same datum as the BFE. Vertical Datum 100.0=H.A.G. NATURAL Benchmark Utilized LOCAL Conversion/Comments NONE Check the measurement used. 100.0 X feet meters (Puerto Rico only) Top of bottom floor (including basement, crawlspace, or enclosure floor) a) X feet 103.9 meters (Puerto Rico only) Top of the next higher floor b) NA X feet meters (Puerto Rico only) Bottom of the lowest horizontal structural member (V Zones only) c) NA X feet meters (Puerto Rico only) d) Attached garage (top of slab) 102.5 X feet Lowest elevation of machinery or equipment servicing the building meters (Puerto Rico only) (Describe type of equipment and location in Comments) 99.8 X feet f) Lowest adjacent (finished) grade next to building (LAG) meters (Puerto Rico only) 100.0 X feet g) Highest adjacent (finished) grade next to building (HAG) meters (Puerto Rico only) 99.8 X feet Lowest adjacent grade at lowest elevation of deck or stairs, including meters (Puerto Rico only) h) est NATURAL g When B.9 is a depth above grade, it is required to indicate high

SECTION D - SURVEYOR, ENGINEER, OR ARCHITECT CERTIFICATION

This certification is to be signed and sealed by a land surveyor, engineer, or architect authorized by law to certify elevation information. I certify that the information on this Certificate represents my best efforts to interpret the data available. I understand that any false statement may be punishable by fine or imprisonment under 18 U.S. Code, Section 1001.

Were latitude and longitude in Section A provided by a

ZIP Code

Check here if comments are provided on back of form.


licensed land surveyor? Yes License Number AZ RLS 31031 Certifier's Name EDGAR B. REYNOLDS JR

Company Name EDGAR REYNOLDS AND ASSOCIATES LAND SURVEYOR

1926 W. CALLE MECEDORA

Date 1/17/2012 Telephone 520-884-0292

See reverse side for continuation.



EXPIRES 3-31-2012

FEMA Form 81-31. Mar 09

Replaces all previous editions

IMPORTANT: In these spaces,	/B/JB F	For Insurance Company Use: Policy Number				
Building Street Address (including Ap 040 W VIA SANTA DOROTE	Упрастия Р					
City TUCSON	State	Z		ZIP Code C	Company NAIC Number	
SECTIO	N D - SURVEYOR, ENGINEER	, OR ARCHITE	CT CERTIFIC	ATION (CONTI	NUED)	
Copy both sides of this Elevation Cer	tificate for (1) community official, (2)	insurance agent/	company, and	(3) building owner.		
ghest adjacent natural grade is1	nent (C3.e) is theAC_ and the FUE 100.00 Lowest adjacent natural grad OME NO SKIRTING THER	e is99.8			e this elevation.	
LOWEST STRUCTURAL	MEMBER	11/1/1/	17 460 mg	AF SOUND S	CLASSINAL SHAPE	
Signature	2	Date	1/17/2012		☐ Check here if attachments	
SECTION E - BUILDING EL	EVATION INFORMATION (SUR	EVEY NOT REC	(UIRED) FOR	ZONE AO AND		
 and C. For Items E1-E4, use natura E1. Provide elevation information for grade (HAG) and the lowest ad a) Top of bottom floor (including b) Top of bottom floor floor	or the following and check the appropriate of the following and check the appropriate of the following basement, crawlspace of the following permanent flood openings properties of the building is feet me ind/or equipment servicing the building in number is available, is the top of the following much properties are considered to the following much prope	surement used. priate boxes to si priate boxes or priate boxes or	presentation in Section American Americ	meters above meters. above meters above meters above ee pages 8-9 of In or below the HAG. meters above dance with the coron G.	e or below the highest adjacent or below the HAG. or below the LAG. structions), the next higher floor HAG. e or below the HAG. nmunity's floodplain management	
Property Owner's or Owner's Authori			1521	ning_l # mel	and the management	
Address	THE PROPERTY OF THE PARTY OF TH	City		State	ZIP Code	
Signature design 3A		O Dat SO W	A VEL	Telephone	DQC	
Comments	(g) anthony [35] Indepth	Settle Compact	William or	or god projection to canonic person	and the state of the system	
= ton sunto	E. A.F. A. 188 A.F. III. A.P. A.D. Cai	, AM, AM, MA , AM, am as assiste	U V (WE THE SAME		Check here if attachment	
he local official who is authorized by	SECTION G - COMMU					
nd G of this Elevation Certificate. Co The information in Section C is authorized by law to certify A community official complete	implete the applicable item(s) and significant of the commentation	gn below. Check on that has been se e source and date in Zone A (withou	the measurement signed and seal of the elevation that a FEMA-issue	ent used in Items C ed by a licensed s n data in the Comr d or community-is:	68 and G9. urveyor, engineer, or architect who ments area below.)	
G4. Permit Number	G5. Date Permit Issued	nty noodpidit mai			nce/Occupancy Issued	
FPUP# 07-066E	Co. Date reffill Issued	8.02	OU. Date Cert	modile Of Compilar	loor-occupancy issued	
7. This permit has been issued for:	New Construction Su	bstantial Improve	ment	PAR COMMENT	(-0.1) (1/4)	
8. Elevation of as-built lowest floor	(including basement) of the building	9 (10)	feet	meters (PR)	Datum	
BFE or (in Zone AO) depth of floor	oding at the building site		_ leet	meters (PR)	Datum	
Community's design flood elevati	ion	Enths	feet	meters (PR)	Datum	
ocal Official's Name		Title				
Community Name		Telep	hone		· ·	
gnature		Date				
Comments						
	ولد را ال		A 111		Check here if attachmen	

FPUP# 07-066E


Building Photographs


Continuation Page

				For Insurance Company Use:
Building Street Address (includi	Policy Number			
3040 W VIA SANTA DOROTI				
City TUCSON	State	AZ	ZIP Code 85746	Company NAIC Number

If submitting more photographs than will fit on the preceding page, affix the additional photographs below. Identify all photographs with: date taken; "Front View" and "Rear View"; and, if required, "Right Side View" and "Left Side View."







Porch removal verified by District staff 02/13/12.

