OMB No. 1660-0008 Expires March 31, 2012

U.S. DEPARTMENT OF HOMELAND SECURITY Federal Emergency Management Agency

National Flood Insurance Program

Important: Read the instructions on pages 1-9.

ELEVATION CERTIFICATE

SECTION A - PROPERTY INFORMATION	For Insurance Company Use:
A1. Building Owner's Name Salome Corona & Domitila Solorzano	Policy Number
A2. Building Street Address (including Apt., Unit, Suite, and/or Bldg. No.) or P.O. Route and Box No. 7160 S Anson Ln	Company NAIC Number
City Sahuarita State AZ	ZIP Code 85629
A3. Property Description (Lot and Block Numbers, Tax Parcel Number, Legal Description, etc.) ax Code 303-64-010D Township 17S Range 14E Section 22	
A4. Building Use (e.g., Residential, Non-Residential, Addition, Accessory, etc.) Accessory: Detached Garage A5. Latitude/Longitude: Lat. 31.938246 Long110.895924 Horizontal A6. Attach at least 2 photographs of the building if the Certificate is being used to obtain flood insurance. A7. Building Diagram Number 12 A8. For a building with a crawlspace or enclosure(s): a) Square footage of crawlspace or enclosure(s) b) No. of permanent flood openings in the crawlspace or enclosure(s) within 1.0 foot above adjacent grade c) Total net area of flood openings? Yes No A9. For a building with an att as ft as f	ached garage: tached garage ado openings in the attached garage adjacent grade d openings in A9.b
SECTION B - FLOOD INSURANCE RATE MAP (FIRM) INFORMATION	
B1. NFIP Community Name & Community Number Pima County / 040073 B2. County Name Pima County	B3. State AZ
B4. Map/Panel Number B5. Suffix B6. FIRM Index Date Effective/Revised Date C-16-11 B8. Flood Zone(s)	B9. Base Flood Elevation(s) (Zono AO, use base flood depth) 100.5
SECTION C - BUILDING ELEVATION INFORMATION (SURVEY REQUIDED IN Building elevations are based on: Construction Drawings* Building Under Construction* A new Elevation Certificate will be required when construction of the building is complete. Elevations – Zones A1-A30, AE, AH, A (with BFE), VE, V1-V30, V (with BFE), AR, AR/A, AR/AE, AR/A1-A30, AR/A below according to the building diagram specified in Item A7. Use the same datum as the BFE.	Finished Construction
Benchmark Utilized LOCALASSUMED - HIGHEST HOT NAT, GRADE Vertical Datum LOCAL ASSE	
Benchmark Utilized Local Assumed - Highest ADT NAT, GRADE Vertical Datum Local Assumed Conversion/Comments No. 16 Check the measure	MED -
Check the measure a) Top of bottom floor (including basement, crawlspace, or enclosure floor) Top of the next higher floor Bottom of the lowest horizontal structural member (V Zones only) Attached garage (top of slab) Lowest elevation of machinery or equipment servicing the building (Describe type of equipment and location in Comments) Lowest adjacent (finished) grade next to building (HAG) Highest adjacent grade at lowest elevation of deck or stairs, including	MED -
Check the measure a) Top of bottom floor (including basement, crawlspace, or enclosure floor) Top of the next higher floor Bottom of the lowest horizontal structural member (V Zones only) Attached garage (top of slab) Lowest elevation of machinery or equipment servicing the building (Describe type of equipment and location in Comments) Lowest adjacent (finished) grade next to building (HAG) Highest adjacent grade at lowest elevation of deck or stairs, including \$99.\$\frac{1}{2}\$ feet measure	rement used. Reters (Puerto Rico only)
Check the measur a) Top of bottom floor (including basement, crawlspace, or enclosure floor) b) Top of the next higher floor c) Bottom of the lowest horizontal structural member (V Zones only) d) Attached garage (top of slab) e) Lowest elevation of machinery or equipment servicing the building (Describe type of equipment and location in Comments) f) Lowest adjacent (finished) grade next to building (LAG) g) Highest adjacent (finished) grade next to building (HAG) h) Lowest adjacent grade at lowest elevation of deck or stairs, including 99 T X feet me structural support When 8.9 is a depth above grade, it is required to indicate highest and lowest NATURAL grade in Section D Comments SECTION D - SURVEYOR, ENGINEER, OR ARCHITECT CERTIFICAT This certification is to be signed and sealed by a land surveyor, engineer, or architect authorized by law to certify elevinformation. I certify that the information on this Certificate represents my best efforts to interpret the data available. I understand that any false statement may be punishable by fine or imprisonment under 18 U.S. Code, Section 1001. Were latitude and longitude in Section A provided by licensed land surveyor? Yes No	ement used. leters (Puerto Rico only)
Check the measur a) Top of bottom floor (including basement, crawlspace, or enclosure floor) b) Top of the next higher floor c) Bottom of the lowest horizontal structural member (V Zones only) d) Attached garage (top of slab) e) Lowest elevation of machinery or equipment servicing the building (Describe type of equipment and location in Comments) f) Lowest adjacent (finished) grade next to building (LAG) g) Highest adjacent (finished) grade next to building (HAG) h) Lowest adjacent grade at lowest elevation of deck or stairs, including structural support When 8.9 is a depth above grade, it is required to indicate highest and lowest NATURAL grade in Section D Comments SECTION D - SURVEYOR, ENGINEER, OR ARCHITECT CERTIFICAT This certification is to be signed and sealed by a land surveyor, engineer, or architect authorized by law to certify elevinformation. I certify that the information on this Certificate represents my best efforts to interpret the data available. I understand that any false statement may be punishable by fine or imprisonment under 18 U.S. Code, Section 1001. Check here if comments are provided on back of form. Vertifier's Name, License Number 4 20 5 3 6 8 16 17 18 18 18 18 18 18 18 18 18 18 18 18 18	ement used. leters (Puerto Rico only)
Check the measur a) Top of bottom floor (including basement, crawlspace, or enclosure floor) b) Top of the next higher floor c) Bottom of the lowest horizontal structural member (V Zones only) d) Attached garage (top of slab) e) Lowest elevation of machinery or equipment servicing the building (Describe type of equipment and location in Comments) f) Lowest adjacent (finished) grade next to building (LAG) g) Highest adjacent (finished) grade next to building (HAG) h) Lowest adjacent grade at lowest elevation of deck or stairs, including structural support When 8.9 is a depth above grade, it is required to indicate highest and lowest NATURAL grade in Section D Comments SECTION D - SURVEYOR, ENGINEER, OR ARCHITECT CERTIFICAT This certification is to be signed and sealed by a land surveyor, engineer, or architect authorized by law to certify elevinformation. I certify that the information on this Certificate represents my best efforts to interpret the data available. I understand that any false statement may be punishable by fine or imprisonment under 18 U.S. Code, Section 1001. Check here if comments are provided on back of form. License Number 4 24,5336	ement used. leters (Puerto Rico only)

IMPORTANT: In these spaces, copy the corresponding information from Section A.			F	For Insurance Company Use:		
Building Street Address (including Apt., Unit, Suite, and/or Bldg. No.) or P.O. Route and Box No. 17160 S Anson Ln					Policy Number	
City Sahuarita	State	AZ	ZIF 856		ompany NAIC Number	
SECTIO	N D - SURVEYOR, ENGINEER	R, OR ARCHITE	CT CERTIFICA	TION (CONTIN	(UED)	
Copy both sides of this Elevation Cer						
Comments The lowest service equipn ighest adjacent natural grade is		and the <u>WO</u> it natural grade is			is/are above this elevation.	
Signature	(.0)	Date				
James 1	A Drue		270212		Check here if attachment	
SECTION E - BUILDING EL	EVATION INFORMATION (SU	RVET NOT REC	QUIKED) FOR 2	ONE AO AND	ZONE A (WITHOUT BEE)	
E5. Zone AO only: If no flood dept	for the following and check the appreciate the following and check the appreciate the following basement, crawlspace to the following basement, crawlspace to the following permanent flood openings possible to the building is	opriate boxes to s ure) is ure) is id in Section A Item feet met bove or iii. is the bottom floor e	ms of a recovery of the level o	neters above neters above neters above neters below the H aG. neters above neters above neters above neters above	or below the HAG. or below the LAG. structions), the next higher floor	
	ON F - PROPERTY OWNER (O				ATION	
The property owner or owner's author	orized representative who complete	s Sections A, B, a	nd E for Zone A (v	vithout a FEMA-is	ssued or community-issued BFE)	
or Zone AO must sign here. The sta		correct to the be	st of my knowledg	е.		
Property Owner's or Owner's Authori	ized Representative's Name	Maria Maria 1	o institutions			
Address		City		State	ZIP Code	
Signature	TO THE REAL PROPERTY.	Da		Telephone		
Comments						
		residence and		the middle of the spirit	Check here if attachme	
	SECTION G - COMMU	JNITY INFORM	ATION (OPTION	IAL)		
is authorized by law to certif A community official comple		sign below. Check ion that has been ne source and dat I in Zone A (withou	the measuremen signed and sealed e of the elevation of at a FEMA-issued	t used in Items G by a licensed so data in the Comn or community-iss	8 and G9. urveyor, engineer, or architect wh nents area below.)	
G4. Permit Number 08-445E	G5. Date Permit Issued		G6. Date Certific	ate Of Complian	ce/Occupancy Issued	
7. This permit has been issued for:		ubstantial Improve		meters (PR)	Date of the second	
 Elevation of as-built lowest floor BFE or (in Zone AO) depth of flo 	(including basement) of the building oding at the building site			meters (PR)	Datum	
10. Community's design flood elevat			leet [meters (PR)	Datum	
20 C 22 C 30 N		STORE STORE STORE	Same to the second			
Local Official's Name		Title	H THEREIT \$4 SALES		refressel of tables as a fitte	
Community Name	SPECIAL AVE A	Tele	phone	ng)		
Signature	C8342491	Date		1 Rum	- NIVIN COMPANY	
Comments			National Property of the Control of			
	AC 25/44	Last	To valence!	TA TANA	Take Million Chill	
grante di Amerika	17 - 18 - 18 - 18 - 18 - 18 - 18 - 18 -		7756477			
	1000	Total Viet			Check here if attachme	

Building Photographs See Instructions for Item A6.

	For Insurance Company Use:
Building Street Address (including Apt., Unit, Suite, and/or Bldg. No.) or P.O. Route and Box No. 17160 S Anson Lnl	Policy Number
City Sahuarita State AZ ZIP Code 85629	Company NAIC Number

If using the Elevation Certificate to obtain NFIP flood insurance, affix at least two building photographs below according to the instructions for Item A6. Identify all photographs with: date taken; "Front View" and "Rear View"; and, if required, "Right Side View" and "Left Side View." If submitting more photographs than will fit on this page, use the Continuation Page, following.

SOUTHEAST FACE




NORTHEAST FACE



NORTHEAST FACE




NORTHWEST FACE




Building Photographs Continuation Page

	For Insurance Company Use:
Building Street Address (including Apt., Unit, Suite, and/or Bldg. No.) or P.O. Route and Box No. 17160 S Anson Lnl	Policy Number
City Sahuarita State AZ ZIP Code 85629	Company NAIC Number

If submitting more photographs than will fit on the preceding page, affix the additional photographs below. Identify all photographs with: date taken; "Front View" and "Rear View"; and, if required, "Right Side View" and "Left Side View."







SOUTHWEST FACE

