'15 JUN 8 PH12:05

U.S. DEPARTMENT OF HOMELAND SECURITY FEDERAL EMERGENCY MANAGEMENT AGENCY National Flood Insurance Program

ELEVATION CERTIFICATE

IMPORTANT: Follow the instructions on pages 1-9.

OMB No. 1660-0008 Expiration Date: July 31, 2015

| - | | SECTION | A - PROPERTY IN | FORMATION | FC | OR INSURANCE | COMPANY USE |
|---|--------------------|--|--|-------------------------------|--------------------------|-----------------|--|
| | | | | Policy Number: | | | |
| A2. Building Street Address (including Apt., Unit, Suite, and/or Bldg. No.) or PO. Route and Box No. 5267 N. Mount Lemmon Short Road | | | Co | Company NAIC Number: | | | |
| City Tucson | | | State | AZ | ZIP | Code 85749 | |
| A3. Property Description ax Code 205-32-005I | (Lot and Block N | lumbers, Tax Parcel Nu 13S Range 16E | mber, Legal Description | | | | |
| | | | | | | Garage) | |
| A5. Latitude/Longitude: | Lat. 32.302591 | L CONSTITUTION, AUGISTON, AU | ccessory, etc.) Reside Long110.743330 | | Horizontal Da | tum: NAD 1 | 927 X NAD 1983 |
| A6. Attach at least 2 ph | otographs of the | building if the Certifica | te is being used to obta | ain flood insurance | e. | | - |
| A7. Building Diagram Nu | | | | AO Fara building | | | |
| A8. For a building with a a) Square footage | | | N.A. sq ft | A9. For a building | otage of attac | | 827 sq ft |
| | | in the crawlspace or | N.A. | | - | 0 0 | the attached garage |
| | nin 1.0 foot above | | N A | within 1.0 |) foot above a | djacent grade | 055 |
| c) Total net area of d) Engineered floor | | | sq in | | | penings in A9.b | |
| d) Engineered noor | openings | Yes No | | a) Engineere | ed flood openi | ngs? ∐Yes | ☑ No |
| | | | NSURANCE RATE N | | ORMATION | | |
| B1. NFIP Community Nar Pima County / 040073 | ne & Community | Number | B2. County Name | Pima County | | В3. | State AZ |
| B4. Map/Panel Number | B5. Suffix | B6. FIRM Index Date | B7. FIRM Panel E Revised Date | | lood Zone(s) | | d Elevation(s) (Zone |
| 04019C 1740 | M | 9/28/12 | 9/28/12 | | X | 2844.5 | ase flood depth) |
| B10. Indicate the source | | | or base flood depth ent | ered in Item B9: | ido Enginee | ring 08/2009 | |
| ☐ FIS Profile ☐ ☐ ☐ ☐ ☐ ☐ ☐ ☐ ☐ ☐ ☐ ☐ ☐ ☐ ☐ ☐ ☐ ☐ ☐ | | | • | | her/Source: _ | 1111g 00/2009 | |
| B12. Is the building locat | | | | | | Yes X No | |
| Designation Date: _ | | / CBRS | OPA | THIS TI TOLOGICA A | ca (0174). | _ 103 | |
| | | | | | | | |
| | SECTION | ON C - BUILDING I | ELEVATION INFORM | IATION (SURVE | Y REQUIRE | D) | |
| C1. Building elevations a *A new Elevation Ce | | Construction Dra equired when construct | wings* | ng Under Construc Implete. | tion* | Finished Const | ruction |
| C2. Elevations - Zones | | | | | | AR/AO. Comple | te Items |
| C2.a-h below accord Benchmark Utilized: | Geo. Control | ng diagram specified in | Item A7. In Puerto Ric | NAVD- | rs. 1988 | | |
| | | | Vertical C | Jatum: | | 3.64. /6 | |
| | | e elevations in items a) just be the same as th | through h) below. | NGVD 1929 💌 N | AVD 1988 _ | Other/Source: | |
| | | | | 2844.5 | _ | surement used. | |
| a) Top of bottom floor (including basement, crawlspace, or enclosure floor) | | | | | | | |
| N.A. | | | | | | | |
| c) Bottom of the lowest horizontal structural member (V Zones only) M feet meters M feet meters N.A. M feet meters | | | | | | | |
| | | equipment servicing th | e huilding | 2846.0 | ▼ feet | meters | |
| | | ocation in Comments) | o danding | | Can root | | |
| f) Lowest adjacent | (finished) grade r | next to building (LAG) | _ | 2844.2 | X feet | ☐ meters | |
| g) Highest adjacent | (finished) grade | next to building (HAG) | | 2844.5 | X feet | ☐ meters | |
| | _ | elevation of deck or sta | irs, including | <u>N.A.</u> | X feet | ☐ meters | |
| structural suppor | When B.9 is a de | pth above grade, it is required | to indicate highest and lowest N | ATURAL grade in Sect | ion D Comments | | |
| | SECT | TION D - SURVEYO | R, ENGINEER, OR A | ARCHITECT CE | RTIFICATIO | N | |
| This certification is to be s | | | | | | n | |
| information. I certify that t I understand that any false | | | | | | | olessional |
| ☑ Check here if comment | | | ere latitude and longitude | | | 18 | TIFICATA |
| Check here if attachme | | | ensed land surveyor? | ☐ Yes ☐ No | _ | | 15293 2 |
| Certifier's Name | , | | | License Number 15293 Arizo | ne | Regis | JUSTIN M. |
| Justin M. Turner PE | · | | ompany Name | | ii a | | TURNER |
| Principal | | | rrovo Engineering | | 7ID Code | | The state of the s |
| 5675 N. Oracle Roa | d . | | ı ucson | State AZ | ZIP Code 85704 | | THE REAL PROPERTY. |

Signature

HAM EIRER

Date 06-04-2015

Telephone 520-882-0206

ELEVATION CERTIFICATE, page 2

| IMPORTANT: In these spaces, copy the corresponding information from Section A. | | | | FOR INSURANCE COMPANY USE | | | |
|--|--|------------------------|--------------------|---------------------------|------------------|----------------------|--|
| Building Street Address (including Apt., Unit, Suite, and/or Bldg. No.) or PO. Route and Box No. 5267 N. Mount Lemmon Short Road | | | | Policy Number: | | | |
| Tucson Tucson | Chate 710 Oct | | 19 | Company NAIC Number: | | | |
| SECTION D - | - SURVEYOR, ENGINEER, OF | ARCHITECT CE | RTIFICATION | (CONT | INUED) | | |
| opy both sides of this Elevation Certificate | e for (1) community official, (2) ins | surance agent/comp | any, and (3) buil | ding owr | ner. | | |
| omments The lowest service equipment (C | 3.e) is the _base of the water heate | r and the _N.A | is/are above this | elevation | n. Highest adjac | ent natural grade is | |
| 5.5 . Lowest adjacent natural grade is 2844 | .2 . There are a total of four (4) ve | ents in two walls, eac | h is 9 1/2 " H x 2 | 2 1/2 " V | V, and covered v | with 1/4" metal scre | |
| ignature Chamber | | Date 06-04-2 | 015 | | | | |
| SECTION E - BUILDING ELEVAT | ION INFORMATION (SURVEY | NOT REQUIRED |) FOR ZONE | AO AN | D ZONE A (V | VITHOUT BFE) | |
| or Zones AO and A (without BFE), complete or Items E1–E4, use natural grade, if avail | | | | | uest, complete | Sections A, B,and | |
| Provide elevation information for the fol grade (HAG) and the lowest adjacent grade | | boxes to show whet | her the elevation | n is abov | e or below the | highest adjacent | |
| a) Top of bottom floor (including baseme | | | □ feet □ m | notore | □ above or □ | below the HAG. | |
| b) Top of bottom floor (including baseme | | | ☐ feet ☐ m | | _ | below the LAG. | |
| 2. For Building Diagrams 6–9 with perman | | ctic A Items 3 and | | | Instructions). | Delon the Dia. | |
| the next higher floor (elevation C2.b in t | | | feet □ m | | _ | below the HAG. | |
| 3. Attached garage (top of slab) is | | | et 🗆 m | neters | above or | below the HAG. | |
| 1. Top of platform of machinery and/or eq | uipment servicing the building is | | ☐ feet ☐ m | neters | above or [| below the HAG. | |
| 5. Zone AO only: If no flood depth number ordinance? ☐ Yes ☐ No ☐ Unknown | is available, is the top of the bottown. The local official must certify | | | the cor | mmunity's flood | plain management | |
| SECTION F - | PROPERTY OWNER (OR OV | VNER'S REPRES | ENTATIVE) CE | ERTIFIC | CATION | | |
| ne property owner or owner's authorized re one AO must sign here. The statements in | | | | a FEMA- | issued or comr | nunity-issued BFE) | |
| roperty Owner or Owner's Authorized Repre | | | | | | | |
| lress City | | | State ZIP Code | | | | |
| gnature | | Date | | Telepho | one | | |
| omments | | | | | | | |
| | | | | | Check h | nere if attachments | |
| | SECTION G - COMMUNIT | Y INFORMATION | (OPTIONAL) | | - | | |
| ne local official who is authorized by law or of this Elevation Certificate. Complete the | | | | | | | |
| i1. The information in Section C was who is authorized by law to certify | elevation information. (Indicate t | the source and date | of the elevation | n data in | the Comments | s area below.) | |
| 2. A community official completed Se3. The following information (Items G | | | | | ssued BFE) or A | cone AO. | |
| 4. Permit Number 08-626E | G5. Date Permit Issued | G6. | Date Certificate | Of Com | pliance/Occupa | ancy Issued | |
| 7. This permit has been issued for: | New Construction Substa | ntial Improvement | | | | | |
| Elevation of as-built lowest floor (inclu | | • | | eters | | | |
| 9. BFE or (in Zone AO) depth of flooding | at the building site: | | _ | eters | | | |
| 10. Community's design flood elevation: | | | □ feet □ m | eters | Datum | | |
| ocal Official's Name | | Title | | | | | |
| ommunity Name | | Telephone | | | | 11-1 | |
| ignature | | Date | | | | | |
| comments | | | | | | | |
| | | | | | | | |
| | -1,- | | 1. 1/- Person | | | | |
| Medical | | | | | Check | here if attachment | |


ELEVATION CERTIFICATE, page 3

BUILDING PHOTOGRAPHS


See Instructions for Item A6.

| IMPORTANT: In these spaces, copy to | FOR INSURANCE COMPANY USE | |
|---|---------------------------|----------------------|
| Building Street Address (including Apt. 5267 N. Mount Lemma | Policy Number: | |
| City Tucson | State ZIP Code 85749 | Company NAIC Number: |

If using the Elevation Certificate to obtain NFIP flood insurance, affix at least 2 building photographs below according to the instructions for Item A6. Identify all photographs with date taken; "Front View" and "Rear View"; and, if required, "Right Side View" and "Left Side View." When applicable, photographs must show the foundation with representative examples of the flood openings or vents, as indicated in Section A8. If submitting more photographs than will fit on this page, use the Continuation Page.



North View photo taken June 2, 2015



East View photo taken June 2, 2015

08-626E


ELEVATION CERTIFICATE, page 4

BUILDING PHOTOGRAPHS

Continuation Page

| IMPORTANT: In these spaces, copy t | FOR INSURANCE COMPANY USE | |
|--|---|----------------------|
| Building Street Address (including Apt 5267 N. Mount Lem | , Unit, Suite, and/or Bldg. No.) or PO. Route and Box No. mon Short Road | Policy Number: |
| City Tucson | State AZ ZIP Code 85749 | Company NAIC Number: |

If submitting more photographs than will fit on the preceding page, affix the additional photographs below. Identify all photographs with: date taken; "Front View" and "Rear View"; and, if required, "Right Side View" and "Left Side View." When applicable, photographs must show the foundation with representative examples of the flood openings or vents, as indicated in Section A8.



South View photo taken June 2, 2015



Typical Screened Vent 9.5" x 22.5" each photo taken June 2, 2015