FPUP# 09-550E

National Flood Insurance Program

P 08 CP 08504

U.S. DEPARTMENT OF HOMELAND SECURITY FEDERAL EMERGENCY MANAGEMENT AGENCY

ELEVATION CERTIFICATE IMPORTANT: Follow the instructions on pages 1-9.

accorded

OMB No. 1660-0008

Expiration Date: July 31, 2015

72 MOV 5 PM 27:32

		SECTION A	- PROPERTY IN	IFORMATION	FC	OR INSURANCE COMPANY USE		
A1. Building Owner's Nar	All Jilla, G&G Fillancial Inc.					Policy Number:		
2900 N. Buck Ln.	00 N. Buck Ln.					ompany NAIC Number:		
City Tucson	City Tucson State AZ					Code 85745		
ax Code 103-17-313A	Township	lumbers, Tax Parcel Number 13S Range 13E Se	ection 32	, ,				
		esidential, Addition, Acces Long				dence tum: □ NAD 1927 🛚 N AD 1983		
	otographs of the	building if the Certificate is	being used to obt	tain flood insuran	ce.			
A7. Building Diagram Nu A8. For a building with a a) Square footage o	crawlspace or er		/A sq ft	A9. For a building	ng with an attac	N/A		
b) No. of permanent enclosure(s) with	in 1.0 foot above	adjacent grade	/A	WIGHT 1	.0 foot above a	NIIA		
c) Total net area ofd) Engineered flood		Yes Ø No	sq in		t area of flood or red flood open	openings in A9.b $\frac{N/A}{}$ sq in ings? \square Yes \square No		
	SEC	TION B - FLOOD INSU	RANCE RATE	MAP (FIRM) IN	FORMATION			
B1. NFIP Community Nam Pima County / 040073	e & Community	Number	B2. County Nam	e Pima Count	v	B3. State AZ		
B4. Map/Panel Number	B5. Suffix	B6. FIRM Index Date	B7. FIRM Panel I		Flood Zone(s)	B9. Base Flood Elevation(s) (Zone		
04019C 1668	L	9-28-12	Revised Date 6-16-1		AE	AO, use base flood depth) 2373.4		
		Elevation (BFE) data or ba		tered in Item B9:				
☐ FIS Profile ☐			ther/Source:	/D 1099 □ /	Other/Source: _			
		arrier Resources System (Yes No		
Designation Date:		_	OPA	erwise Protected	AICA (OFA)!	les ANO		
500,8,101,01, 501,01				AATION (CUD)	EV DEALUDE	70		
		ON C - BUILDING ELEV						
C1. Building elevations a *A new Elevation Cer		Construction Drawing quired when construction of	_	ng Under Constru omplete.	iction* 🙀	Finished Construction		
C2.a-h below accord	ing to the building	k (with BFE), VE, V1–V30, V ng diagram specified in Iten Geodetic Point "AV0 "	n A7. In Puerto Ric	o only, enter met	ers.	AR/AO. Complete Items		
		elevations in items a) thro			NAVD 1988 F	Other/Source:		
		ust be the same as that us	-			surement used.		
a) Top of bottom floo	or (including base	ment, crawlspace, or enclo	osure floor)	2372.24	🔀 feet	meters		
b) Top of the next hi	gher floor				X feet	meters		
		ructural member (V Zones	only)		X feet	meters		
d) Attached garage (N/A 2372.46	X feet	meters		
		equipment servicing the bu ocation in Comments)	ilding		🔀 feet	meters		
f) Lowest adjacent (finished) grade n	ext to building (LAG)		2368.97	X feet	meters		
g) Highest adjacent	(finished) grade r	next to building (HAG)		2372.42	🛚 feet	meters		
	•	levation of deck or stairs, i	including	<u>N/A</u>	X feet	☐ meters		
structural support	When B.9 is a de	pth above grade, it is required to ind	icate highest and lowest !	NATURAL grade in Se	ction D Comments			
	SECT	ION D - SURVEYOR, E	NGINEER, OR	ARCHITECT CI	RTIFICATIO	N L		
This certification is to be si information. I certify that the I understand that any false	e information on	this Certificate represents i	my best efforts to i	nterpret the data	available.			
Check here if comments Check here if attachmen	are provided on	back of form. Were la	atitude and longitued land surveyor?		rovided by a	- 52699		
Certifier's Name Taylor Webb		and the same		License Number 52699		P.52699 TAYLOR J.		
Title Land Surveyor			iny Name w Land Survey			HERE WALL		
		APPO	THE R PARTY OF LANDS			10 10 10 10 10 10 10 10 10 10 10 10 10 1		

Land Surveyor Address 3121 E Kleindale

Signature

State AZ

City 1 ucson

Date 4/25/2014

ZIP Code 85716

Telephone (520)881-2155

FPUP# 09-550E P 08 CP 08504

ELEVATION CERTIFICATE, page 2

IMPORTANT: In these spaces, copy the corresponding information from Section A. Building Street Address (including Apt., Unit, Suite, and/or Bldg. No.) or P.O. Route and Box No. 2900 N. Buck Ln.				FOR INSURANCE COMPANY USE Policy Number:			
SECTION D	– SURVEYOR, ENGINEER, OR AR	CHITECT CERTIFIC	CATION (CON	TINUED)			
Copy both sides of this Elevation Certifica	te for (1) community official, (2) insuran	ce agent/company, an	d (3) building ov	vner.			
Comments The lowest service equipment (C3.e) is the water heater and all other eq	uipment is above this e	evation.				
Signature 3/1 M	ll.	Date 4/25/2014					
SECTION E - BUILDING ELEVA	TION INFORMATION (SURVEY NO	T REQUIRED) FOR	ZONE AO AI	ND ZONE A (WITHOUT BFE)			
SECTION F The property owner or owner's authorized zone AO must sign here. The statements	lable. Check the measurement used. In collowing and check the appropriate boxed (LAG). Inent, crawlspace, property of the diagrams) of the building is provided a savailable, is the top of the bottom flown. The local official must certify this presentative who completes Sections in Sections A, B, and E are correct to the	Puerto Rico only, enters to show whether the sto sh	er meters. elevation is above meters eet meters ee pages 8–9 coeet meters eet	ove or below the highest adjacent above or below the HAG. above or below the LAG. Instructions), above or below the HAG. above or below the HAG. above or below the HAG. community's floodplain management			
Property Owner or Owner's Authorized Rep Address	resentative's Nan	City	State	ZIP Code			
Signature		Date	Teleph				
Comments			h				
				Check here if attachments.			
	SECTION G - COMMUNITY IN	FORMATION (OPTI	ONAL)				
The local official who is authorized by law or G of this Elevation Certificate. Complete the G1. The information in Section C was who is authorized by law to certif G2. A community official completed S G3. The following information (Items	e applicable item(s) and sign below. Chec taken from other documentation that y elevation information. (Indicate the s action E for a building located in Zone A	ck the measurement us has been signed and a ource and date of the without a FEMA-issue	ed in Items G8– sealed by a lice elevation data ed or community	G10. In Puerto Rico only, enter meters nsed surveyor, engineer, or architec in the Comments area below.)			
G4. Permit Number 09-550E	G5. Date Permit Issued	G6. Date C	ertificate Of Cor	mpliance/Occupancy Issued			
G7. This permit has been issued for: G8. Elevation of as-built lowest floor (inclined). G9. BFE or (in Zone AO) depth of flooding G10. Community's design flood elevation: Local Official's Name				Datum Datum Datum			
Community Name		Telephone					
Signature		Date					
Comments							
A DC YOLK				***************************************			
				Check here if attachments.			


ELEVATION CERTIFICATE, page 3

BUILDING PHOTOGRAPHS

See Instructions for Item A6.

IMPORTANT: In these spaces, copy the corre	FOR INSURANCE COMPANY USE	
Building Street Address (including Apt., Unit, S 2900 N. Buck Ln.	Policy Number:	
City	State ZIP Code 85745	Company NAIC Number:

If using the Elevation Certificate to obtain NFIP flood insurance, affix at least 2 building photographs below according to the instructions for Item A6. Identify all photographs with date taken; "Front View" and "Rear View"; and, if required, "Right Side View" and "Left Side View." When applicable, photographs must show the foundation with representative examples of the flood openings or vents, as indicated in Section A8. If submitting more photographs than will fit on this page, use the Continuation Page.




09-550E

ELEVATION CERTIFICATE, page 4

BUILDING PHOTOGRAPHS

Continuation Page

IMPORTANT: In these spaces, copy th	FOR INSURANCE COMPANY USE		
Building Street Address (including Apt. 2900 N. Buck Ln.	Policy Number:		
City Tucson	State ZIP Code 85745	Company NAIC Number:	



OMB No. 1660-0008 Expiration Date: July 31, 2015

U.S. DEPARTMENT OF HOMELAND SECURITY FEDERAL EMERGENCY MANAGEMENT AGENCY

National Flood Insurance Program

ELEVATION CERTIFICATE

IMPORTANT: Follow the instructions on pages 1-9.

			- PROPERTY IN	FORMAT	ION	FC	OR INSURAI	NCE CC	MPANY U	SE
A1. Building Owner's Name Ali Jiha, G&G Financial Inc.				Po	Policy Number:					
A2. Building Street Address (including Apt., Unit, Suite, and/or Bldg. No.) or PO. Route and Box No. 2900 N. Buck Ln.					Company NAIC Number:					
City Tucson				e AZ		ZIP	Code 85	745		
A3. Property Description x Code 103-17-313A	Township	13S Range 13E	Section 32							
A4. Building Use (e.g., R A5. Latitude/Longitude:	esidential, Non-Re	esidential, Addition, Acce	ssory, etc.) Resid	ential: A	ddition	antal Da		AD 400	7 703 4	14000
A6. Attach at least 2 pho A7. Building Diagram Nu	otographs of the b					ontal Da	tum: N	AD 192	Z/ DAIN	IAD 1983
A8. For a building with a		closure(s):	N/A 6	A9. For a	building with	an attac	hed garage	:	NI/A	
 a) Square footage of the square fo		nciosure(s)	sq π	,	quare footage		0 0		N/A	sq ft
enclosure(s) with	in 1.0 foot above	adjacent grade	N/A	wi	umber of per ithin 1.0 foot	above a	djacent gra	de		garage
 c) Total net area of d) Engineered flood 		A8.b1 Yes ☑ No	N/A sq in		otal net area				N/A No	sq ir
d) Engineered nood								Yes	₩ INO	
		TION B - FLOOD INS		-	-	MATION		- nc		
B1. NFIP Community Nan Pima County / 040073	ne & Community N		B2. County Nam						tate AZ	
B4. Map/Panel Number	B5. Suffix	B6. FIRM Index Date	B7. FIRM Panel Revised Dat		B8. Flood	Zone(s)			Elevation(se flood de	, .
04019C 1668	L	9-28-12	6-16-1		AE		,		73.4	Perry
B10. Indicate the source				tered in Ite	m B9:					
			Other/Source:							
311. Indicate elevation da		_		VD 1988	Other/					
	TT/A	rrier Resources System		erwise Prote	ected Area (PA)?	Yes	No		
Designation Date: _	/ <u>N/A</u>	/ CBRS	☐ OPA							
	SECTIO	N C - BUILDING EL	EVATION INFOR	MATION (SURVEY R	EQUIRE	D)			
C1. Building elevations a *A new Elevation Ce	re based on: rtificate will be re	☐ Construction Drawinguired when construction			construction*	¥	Finished 0	Constru	ction	
C2. Elevations – Zones A C2.a–h below accord	ding to the building	(with BFE), VE, V1–V30, g diagram specified in Ito Geodetic Point "AV	em A7. In Puerto Ri	co only, ent	, AR/A1–A30 er meters. (AVD88	, AR/AH,	, AR/AO. Co	mplete	Items	
		elevations in items a) th			9 NAVD	1988 Г	Other/So	urce: _		
Datum used for build	ding elevations m	ust be the same as that	used for the BFE.		Chack		asurement (
a) Top of bottom flo	or (including base	ment, crawlspace, or end	closure floor)	2372	2.24	x feet	meters			
b) Top of the next h	igher floor		_			X feet	☐ meters	6	-	
		uctural member (V Zone:	s only)			X feet	meters			
d) Attached garage		- demant condition the h		2372	16	x feet	meters			
(Describe type of	equipment and lo	quipment servicing the bocation in Comments)	ounding			M leer	meters	,		
f) Lowest adjacent			_	2368		X feet	meters	S		
		ext to building (HAG)	_	2372	TIA	X feet	meters			
 h) Lowest adjacent structural suppor 	+	evation of deck or stairs				X feet	meters	5		
Strattarar cappor	When B.9 is a dep	oth above grade, it is required to i								. 1
		ION D - SURVEYOR,		_	***				-	11)
his certification is to be s formation. I certify that ti understand that any false	he information on	this Certificate represent	s my best efforts to	interpret the	e data availa	ble.	on _	(ER	PA	
Check here if comments Check here if attachments	s are provided on	back of form. Were	latitude and longitused land surveyor?	ude in Secti			1		DIESESSO	E TO IT
Certifier's Name Taylor Webb				License 1 52699	Number			K	TAYLOR WEBB	1. 14
Title Land Surveyor			pany Name ow Land Surve	v			W	1/8	HERE	15/
Address		City	1 ucson	State A7		Code 5716			SIGNED	1
3121 E Kleindale	1 11	Date		Telephone				110	ZONA U	5//
Signature 1		3410	4/25/2014		(520)881-	2155		EX	0 9-30	5-14

ELEVATION CERTIFICATE, page 2

IMPORTANT: In these spaces, copy the corre	esponding information from Section	on A.	F	OR INSURANCE	COMPANY USE
Building Street Address (including Apt., Unit, S 2900 N. Buck Ln.	Suite, and/or Bldg. No.) or P.O. Rou	ute and Box No.	100	olicy Number:	
City Tucson	State AZ	ZIP Code 85745	C	ompany NAIC Nur	mber:
	SURVEYOR, ENGINEER, OR A		CATION (CON	TINUED	
Copy both sides of this Elevation Certificate for					
Comments The lowest service equipment (C3.e					
	,	1-1			
11					
Signature 7		Date 4/25/2014			
SECTION E - BUILDING ELEVATION	N INFORMATION (SURVEY N		R ZONE AO AI	ND ZONE A	(WITHOUT BFE)
For Zones AO and A (without BFE), complete It For Items E1–E4, use natural grade, if available	ems E1-E5. If the Certificate is in	ntended to support a LO	MA or LOMR-F re		
E1. Provide elevation information for the follow grade (HAG) and the lowest adjacent grade		xes to show whether th	e elevation is ab	ove or below th	ne highest adjacent
a) Top of bottom floor (including basement)	The state of the s		feet meters	above or	below the HAG.
b) Top of bottom floor (including basement	c, crawlspace, or el (re) is _		feet meters	☐ above or	\square below the LAG.
E2. For Building Diagrams 6–9 with permanent	E COMMENT A		see pages 8-9		
the next higher floor (elevation C2.b in the	diagrams) of the building		feet meters		☐ below the HAG. ☐ below the HAG.
E3. Attached garage (top of slab) is E4. Top of platform of machinery and/or equip	ment servicing the huilding is		meters ☐ meters	_	below the HAG.
E5. Zone AO only: If no flood depth number is		_			
	n. The local official must certify th			,	
SECTION F - P	ROPERTY OWNER (OR OWN	NER'S REPRESENTA	TIVE) CERTIF	ICATION	
The property owner or owner's authorized repr	esentative who completes Section	ns A, B, and E for Zone	A (without a FEM	A-issued or co	mmunity-issued BFE) or
Zone AO must sign here. The statements in So Property Owner or Owner's Authorized Represe		the dest of my knowled,	ge.		
		loin.	Ctata	710.0	and a
Address		City	State	ZIP C	ode
Signature		Date	Telep	none	
Comments					
				□ Chec	k here if attachments.
	CECTION C. COMMUNITY	INFORMATION (OR	TIONAL)		A Horo II attachments.
The local official who is authorized by law or ord	SECTION G - COMMUNITY			n complete Sec	otions A. B. C. (or E) and
G of this Elevation Certificate. Complete the ap	plicable item(s) and sign below. Ch	neck the measurement u	sed in Items G8-	G10. In Puerto	Rico only, enter meters.
G1. The information in Section C was tall who is authorized by law to certify el	ken from other documentation the	at has been signed and	sealed by a lice	ensed surveyor	, engineer, or architect
G2. A community official completed Section					
G3. The following information (Items G4-					
G4. Permit Number 09-550E	G5. Date Permit Issued	G6. Date	Certificate Of Co	mpliance/Occu	ipancy Issued
G7. This permit has been issued for:	lew Construction ☐ Substanti	ial Improvement			
G8. Elevation of as-built lowest floor (including				Datum	
G9. BFE or (in Zone AO) depth of flooding at the	the building site:				
G10. Community's design flood elevation:			ect unleters	Datum	
Local Official's Name Francisco	Raminez	Title CF	n		
Community Name Pima Con	nty RFCD	Telephone (52	0) 724	-4600	
Signature F. Ranna		Date 5/05	114		
Comments FFE of existing	9 SFR provided	by separate	El cert	dated	5/05/14 50
by Taylor Webb indice		200	additron	compl	ies.
7 1-910 200 10012				4	
	***			Chec	k here if attachments.


ELEVATION CERTIFICATE, page 3

BUILDING PHOTOGRAPHS

See Instructions for Item A6.

IMPORTANT: In these spaces, copy to	FOR INSURANCE COMPANY USE		
Building Street Address (including Apt. 2900 N. Buck Ln.	Policy Number:		
City Tucson	State ZIP Code 85745	Company NAIC Number:	

If using the Elevation Certificate to obtain NFIP flood insurance, affix at least 2 building photographs below according to the instructions for Item A6. Identify all photographs with date taken; "Front View" and "Rear View"; and, if required, "Right Side View" and "Left Side View." When applicable, photographs must show the foundation with representative examples of the flood openings or vents, as indicated in Section A8. If submitting more photographs than will fit on this page, use the Continuation Page.



09-550E


ELEVATION CERTIFICATE, page 4

BUILDING PHOTOGRAPHS

Continuation Page

IMPORTANT: In these spaces, copy the	FOR INSURANCE COMPANY USE	
Building Street Address (including Apt., 2900 N. Buck Ln.	Unit, Suite, and/or Bldg. No.) or PO. Route and Box No.	Policy Number:
City Tucson	State ZIP Code 85745	Company NAIC Number:

If submitting more photographs than will fit on the preceding page, affix the additional photographs below. Identify all photographs with: date taken; "Front View" and "Rear View"; and, if required, "Right Side View" and "Left Side View." When applicable, photographs must show the foundation with representative examples of the flood openings or vents, as indicated in Section A8.



Right



Let