FPUP# 09-626E

FEMA Form 81-31, Mar 09

P 09 CP 06200

JRITY ELEVATION CERTIFICATE

1/25/n

OMB No. 1660-0008 Despires March 31, 2012

Replaces all previous editions

U.S. DEPARTMENT OF HOMELAND SECURITY Federal Emergency Management Agency

Important: Read the instructions on pages 1-9. National Flood Insurance Program SECTION A - PROPERTY INFORMATION For Insurance Company Usa: A1. Building Owner's Name Policy Number Charles Boit A2. Building Street Address (including Apt., Unit, Suite, and/or Bidg. No.) or P.O. Route and Box No. Company NAIC Number 17610 W Cocoraque Ln City Marana State ZIP Code AZ 85653 A3. Property Description (Lot and Block Numbers, Tax Parcel Number, Legal Description, etc.)

Tax Code 208-11-1170 Township 11S Range 16E Section 20 Tax Code 208-11-1170 A4. Building Use (e.g., Residential, Non-Residential, Addition, Accessory, etc.) Residential: Manufactured Home A5. Latitude/Longitude: Lat. 32.461184 Long. -111.342515 Horizontal Datum: NAD 1927 X NAD 1983 A6. Attach at least 2 photographs of the building if the Certificate is being used to obtain flood insurance. A7. Building Diagram Number 5 A8. For a building with a crawlspace or enclosure(s): A9. For a building with an attached garage: a) Square footage of attached garage a) Square footage of crawlspace or enclosure(s) b) No. of permanent flood openings in the attached garage b) No. of permanent flood openings in the crawlspace or enclosure(s) within 1.0 foot above adjacent grade within 1.0 foot above adjacent grade Total net area of flood openings in A9.b Total net area of flood openings in A8.b d) Engineered flood openings? Yes d) Engineered flood openings? Yes SECTION B - FLOOD INSURANCE RATE MAP (FIRM) INFORMATION B1. NFIP Community Name & Community Number B2. County Name B3. State Pima County AZ Pima County / 040073 B4. Map/Panel Number 86. FIRM Index B5 Suffix **B7. FIRM Panel** 88. Flood B9. Base Flood Elevation(s) (Zone Effective/Revised Date Date Zone(s) AO, use base flood depth) 04019C 1005 L 6-16-11 6-16-11 AE 1898.54 B10. Indicate the source of the Base Flood Elevation (BFE) data or base flood depth entered in Item B9. Community Determined **▼** FIRM FIS Profile Other (Describe) Other (Describe) Highest Adj. Nat. Grade (=100 ft) **▼** NAVD 1988 B11. Indicate elevation datum used for BFE in Item B9: NGVD 1929 B12. Is the building located in a Coastal Barrier Resources System (CBRS) area or Otherwise Protected Area (OPA)?

Designation Date N/A

OPA ☐ Yes SECTION C - BUILDING ELEVATION INFORMATION (SURVEY REQUIRED) C1. Building elevations are based on: Construction Drawings* ■ Building Under Construction* Finished Construction A new Elevation Certificate will be required when construction of the building is complete. C2. Elevations - Zones A1-A30, AE, AH, A (with BFE), VE, V1-V30, V (with BFE), AR, AR/A, AR/AE, AR/A1-A30, AR/AH, AR/AO. Complete Items C2.a-h below according to the building diagram specified in Item A7. Use the same datum as the BFE. NAVD 88 1891.25 09 ZN Elev Benchmark Utilized Vertical Datum Conversion/Comments None Check the measurement used. 1902 Top of bottom floor (including basement, crawlspace, or enclosure floor) feet meters (Puerto Rico oniv) Top of the next higher floor meters (Puerto Rico only) NIA feet Bottom of the lowest horizontal structural member (V Zones only) feet meters (Puerto Rico only) d) Attached garage (top of slab) feet meters (Puerto Rico only) Lowest elevation of machinery or equipment servicing the building 900 meters (Puerto Rico only) feet e) (Describe type of equipment and location in Comments) f) Lowest adjacent (finished) grade next to building (LAG) X feet meters (Puerto Rico only) Highest adjacent (finished) grade next to building (HAG) 7 X feet meters (Puerto Rico only) a) Lowest adjacent grade at lowest elevation of deck or stairs, including 99 meters (Puerto Rico only) structural support When B.9 is a depth above grade, it is required to indicate highest and lowest NATURAL SECTION D - SURVEYOR, ENGINEER, OR ARCHITECT CERTIFICATION This certification is to be signed and sealed by a land surveyor, engineer, or architect authorized by law to certify elevation information. I certify that the information on this Certificate represents my best efforts to interpret the data available. I understand that any false statement may be punishable by fine or imprisonment under 18 U.S. Code, Section 1001 23942 Check here if comments are provided on back of form. Were latitude and longitude in Section A provided by a HOWARD M. licensed land surveyor? Yes No. BROWN Certifier's Name Ucense Number Z3 24 Braun Company Name Title President Address 1 vesor Signature

See reverse side for continuation.

FPUP# 0	9-626E
---------	--------

P 09 CP 06200


	copy the corresponding information from		Fo	Insurance Company Use:
Building Street Address (including Apt., 7610 W Cocoraque Ln	, Unit, Suite, and/or Bldg. No.) or P.O. Route a	nd Box No.	Po	icy Number
Marana	StateAZ	ZIP Co 85653	de Co	mpany NAIC Number
SECTION	D - SURVEYOR, ENGINEER, OR ARCH	HITECT CERTIFICATIO	N (CONTIN	UED)
copy both sides of this Elevation Certif	ficate for (1) community official, (2) insurance a	igent/company, and (3) but	lding owner.	
Comments The lowest service equipment		water heater		is/are above this elevation.
ghest adjacent natural grade is 189	ft Break a wo		•	
Lowest Structural	Member= 1902.3 ft	1	1	
ignature	Dat	e 1/20/12		Check here if attachment
SECTION E SUILDING ELEV	VATION INFORMATION (SURVEY NOT	REQUIRED) FOR ZON	E AO AND	
 E1. Provide elevation information for grade (HAG) and the lowest adjated (HAG) and the lowest	basement, crawlspace poclosure is basement, crawlspace positions is been anneal flood openings provided a Section of the building is feet me book door equipment servicion the building is number is available, is the top of the bottom floor.	a to show whether the elevation of the state	ation is above above	or below the HAG. or below the LAG. tructions), the next higher floor AG. or below the HAG.
	Unknown. The local official must certify this IF - PROPERTY OWNER (OR OWNER)		CERTIFICA	TION
	zed representative who completes Sections A,			
or Zone AO must sign here. The state	ements in Sections A, B, and E are correct to the			
Property Owner's or Owner's Authoriza	ad Representative's Name	w .		
Address	City		State	ZIP Code
Signature	Date		Telephone	
Comments				
				Check here if attachme
	SECTION G - COMMUNITY INFO	PMATION (OPTIONAL	1	Check here it attachme
nd G of this Elevation Certificate. Com The information in Section Com is authorized by law to certify A community official complete	we or ordinance to administer the community's aplete the applicable item(s) and sign below. On was taken from other documentation that has let elevation information. (Indicate the source an ad Section E for a building located in Zone A (was ms G4-G9) is provided for community floodplain.	Check the measurement us been signed and sealed by d date of the elevation data without a FEMA-issued or o	ed in Items G a licensed su in the Comm	B and G9. rveyor, engineer, or architect wh sents area below.)
	OF Date Domek Insued	G6. Date Certificate	Of Complian	ce/Occupancy Issued
34. Permit Number 09-626E	G5. Date Permit Issued			
09-626E 7. This permit has been issued for:	□ New Construction □ Substantial Im			
7. This permit has been issued for: 8. Elevation of as-built lowest floor (in	New Construction	Geet 🔲	meters (PR)	Datum
7. This permit has been issued for: 8. Elevation of as-built lowest floor (ii 9. BFE or (in Zone AO) depth of floor	New Construction	feet	meters (PR)	Datum
7. This permit has been issued for: 8. Elevation of as-built lowest floor (ii 9. BFE or (in Zone AO) depth of floor	New Construction	feet		
7. This permit has been issued for: 8. Elevation of as-built lowest floor (ii 9. BFE or (in Zone AC) depth of floor 10. Community's design flood elevation	New Construction	feet	meters (PR)	Datum
7. This permit has been issued for: 8. Elevation of as-built lowest floor (in 9. BFE or (in Zone AO) depth of floor (in Community's design flood elevation and Official's Name	New Construction	feet	meters (PR)	Datum
7. This permit has been issued for:	New Construction	feet	meters (PR)	Datum
09-626E 7. This permit has been issued for: 8. Elevation of as-built lowest floor (in ground floor) 9. BFE or (in Zone AO) depth of floor 10. Community's design flood elevation Local Official's Name Community Name	New Construction	feet	meters (PR)	Datum


09-626E

Building Photographs Continuation Page

For insurance Company Use: Policy Number Building Street Address (including Apt., Unit, Suite, and/or Bldg. No.) or P.O. Route and Box No. 17610 W Cocoraque Ln City Marana Company NAIC Number ZIP Code State AZ. 85653


If submitting more photographs than will fit on the preceding page, affix the additional photographs below. Identify all photographs with: date taken; "Front View" and "Rear View"; and, if required, "Right Side View" and "Left Side View."





Front

North East



09-626E

Building Photographs Continuation Page

Building Street Address (including Apt., Unit, Suite, and/or Bldg. No.) or P.O. Route and Box No.				For Insurance Company Use: Policy Number
City Marana	State	AZ	ZIP Code 85653	Company NAIC Number

If submitting more photographs than will fit on the preceding page, affix the additional photographs below. Identify all photographs with: date taken; "Front View" and "Rear View"; and, if required, "Right Side View" and "Left Side View."



photo dute Vzolic Right Side North



Back south west