U.S. DEPARTMENT OF HOMELAND SECURITY Federal Emergency Management Agency National Flood Insurance Program

OMB No. 1660-0008 Expiration Date: November 30, 2018

FPUP # 10-080E (VIO 11-317)

ELEVATION CERTIFICATE

Important: Follow the instructions on pages 1-9.

DSD # P10CP00807 Copy all pages of this Elevation Certificate and all attachments for (1) community official, (2) insurance agent/company, and (3) building owner. **SECTION A - PROPERTY INFORMATION** FOR INSURANCE COMPANY USE Policy Number: A1. Building Owner's Name JOHN & EMOGENE SWITTER A2. Building Street Address (including Apt., Unit, Suite, and/or Bldg. No.) or P.O. Route and Company NAIC Number: 11900 N. DERRINGER RD. City State ZIP Code Arizona MARANA 85653 A3. Property Description (Lot and Block Numbers, Tax Parcel Number, Legal Description, etc.) Taxcode: 208-26-0680 Township 12S Range 10E Section 04 RANCHO DEL SOL LINDO LOT 190 A4. Building Use (e.g., Residential, Non-Residential, Addition, Accessory, etc.) Accessory: Detached Garage A5. Latitude/Longitude: Lat. 32.420588 Long. -111.328580 Horizontal Datum: ☐ NAD 1927 💢 NAD 1983 A6. Attach at least 2 photographs of the building if the Certificate is being used to obtain flood insurance.

Pima County Regional Flood Control District requires four (4) photographs. A7. Building Diagram Number 1B A8. For a building with a crawlspace or enclosure(s): (structure has no evawl space) . 11-21-12 a) Square footage of crawlspace or enclosure(s) b) Number of permanent flood openings in the crawlspace or enclosure(s) within 1.0 foot above adjacent grade 9 c) Total net area of flood openings in A8.b 864 sq in d) Engineered flood openings? Yes X No A9. For a building with an attached garage: a) Square footage of attached garage 0 sq ft b) Number of permanent flood openings in the attached garage within 1.0 foot above adjacent grade 0 c) Total net area of flood openings in A9.b 0 sq in d) Engineered flood openings? Yes X No SECTION B -- FLOOD INSURANCE RATE MAP (FIRM) INFORMATION **B1. NFIP Community Name & Community Number B2. County Name** B3. State Arizona Pima County / 040073 **Pima County** B4. Map/Panel **B5.** Suffix **B6. FIRM Index B7. FIRM Panel** B9. Base Flood Elevation(s) B8. Flood Zone(s) Number Date Effective/ (Zone AO, use Base Flood Depth) **Revised Date** 04019C1015 X 100.5 L 09/28/2012 09-28-2011 B10. Indicate the source of the Base Flood Elevation (BFE) data or base flood depth entered in Item B9: FIS Profile FIRM Community Determined Other/Source: B11. Indicate elevation datum used for BFE in Item B9: NGVD 1929 NAVD 1988 Other/Source: Frigness Adjacent Highest Adjacent Natural B12. Is the building located in a Coastal Barrier Resources System (CBRS) area or Otherwise Protected Area (OPA)? Tyes X No **Designation Date:** CBRS OPA

ELEVATION CERTIFICATE

OMB No. 1660-0008 Expiration Date: November 30, 2018

IMPORTANT: In these spaces, copy the corresponding information from Section A.			FOR INSURANCE COMPANY USE	
Building Street Address (including Apt., Unit, Suite, and/o JOHN & EMOGENE SWITTER	or Bidg. No.) or P.O. R	oute and Box No.	Policy Number:	
City	ate Z	P Code	Company NAIC Number	
11900 N. DERRINGER RD.	rizona 8	5653		
SECTION C - BUILDING E	LEVATION INFORM	ATION (SURVEY R	EQUIRED)	
C1. Building elevations are based on: Construct	ion Drawings* B	uilding Under Constru	uction* X Finished Construction	
*A new Elevation Certificate will be required when				
C2. Elevations Zones A1A30, AE, AH, A (with BFE) Complete Items C2.a-h below according to the bu Benchmark Utilized: LOCAL	ilding diagram specifie	BFE), AR, AR/A, AR/ ed in Item A7. In Puerl m:100.0'=H.A.N.G.	AE, AR/A1-A30, AR/AH, AR/AO. to Rico only, enter meters.	
Indicate elevation datum used for the elevations in				
☐ NGVD 1929 ☐ NAVD 1988 ☒ Other Datum used for building elevations must be the sai				
Datum used for building elevations must be the sai	ile as that used for the	, DI L.	Check the measurement used.	
a) Top of bottom floor (including basement, crawls	space, or enclosure flo	or) 100.4	∑ feet ☐ meters	
b) Top of the next higher floor		N/A	feet meters	
c) Bottom of the lowest horizontal structural memb	er (V Zones only)	N/A	feet meters	
d) Attached garage (top of slab)	ica (v Eurice carry)	N/A	feet meters	
e) Lowest elevation of machinery or equipment se (Describe type of equipment and location in Co		NO SERVICES	☐ feet ☐ meters	
		99.8	⊠ feet ☐ meters	
 f) Lowest adjacent (finished) grade next to buildin PCRFCD Note: Indicate lowest adjacent natural grade (LANG) in 	Section D.	100.0		
g) Highest adjacent (finished) grade next to buildin PCRFCD Note: Indicate highest adjacent natural grade (HANG) in h) Lowest adjacent grade at lowest elevation of de	ng (HAG) Section D. eck or stairs, including			
structural support				
SECTION D – SURVEYOR				
This certification is to be signed and sealed by a land si I certify that the information on this Certificate represen statement may be punishable by fine or imprisonment u	ts my best efforts to in	terpret the data availa	law to certify elevation information. able. I understand that any false	
Were latitude and longitude in Section A provided by a	licensed land surveyor	? Yes No	Check here if attachments.	
Certifier's Name	License Number			
EDGAR B. REYNOLDS JR	AZ RLS 31031		TANKS .	
Title LAND SURVEYOR	ERED LAVO SUR			
Company Name			EDGAR B. 2	
EDGAR REYNOLDS AND ASSOCIATES			EDGAR B.	
Address 1926 W .CALLE MECEDORA			\$11/9/201	
City	State	ZIP Code	QUANTUS!	
TUCSON	Arizona	85745		
Signature // 3	Date 11/09/2017	Telephone 520-884-0292	Ext. EXPIRES 3-31-2018	
Copy all pages of this Elevation Certificate and all attachm	ents for (1) community	official, (2) insurance	agent/company, and (3) building owner.	
Comments (jucluding type of equipment and location, p	er C2(e), if applicable)			
The lowest service equipment (C3.e) is the NO	and the SE		is/are above this elevation.	
Highest adjacent natural grade is 100.0 For manufactured homes only: The elevation of the both		nt natural grade is		
For additions: The finished floor elevation of the original DETACHED GARAGE, CONCRETE SLAP ON STEM	existing structure is_			

ELEVATION CERTIFICATE

OMB No. 1660-0008 Expiration Date: November 30, 2018

IMPORTANT: In these spaces somethe source	nanding information	from Castion A	FOR INCURANCE CONTAIN	44105
IMPORTANT: In these spaces, copy the corres Building Street Address (including Apt., Unit, Suit			FOR INSURANCE COMPANY Policy Number:	USE
JOHN & EMOGENE SWITTER	B, and/or Diog. 140.) G	P.O. NOULE and DOX 140.	. Policy Number.	
City	State	ZIP Code	Company NAIC Number	
11900 N. DERRINGER RD.	Arizona	85653	Company 10 as 1 amount	
SECTION E - BUILDIN FOR		ORMATION (SURVEY NIE A (WITHOUT BFE)	IOT REQUIRED)	
For Zones AO and A (without BFE), complete Iter complete Sections A, B,and C. For Items E1–E4, enter meters.	ms E1-E5. If the Certif	ficate is intended to supp		
 E1. Provide elevation information for the following the highest adjacent grade (HAG) and the loval a) Top of bottom floor (including basement, 		LAG).		
b) Top of bottom floor (including basement,		feet		
crawlspace, or enclosure) is E2. For Building Diagrams 6-9 with permanent file	ood openings provide		dor 9 (see pages 1-2 of Instructions	
the next higher floor (elevation C2.b in the diagrams) of the building is		feet n		
E3. Attached garage (top of slab) is		feet 🔲 m	neters allove or below the H	HAG.
E4. Top of platform of machinery and/or equipme servicing the building is	ent	[feet] m	neters above or below the H	IAG.
E5. Zone AO only: If no flood depth number is a floodplain management ordinance?	ailable, is the top of the	e bottom floor elevated in own. The local official m	n accordance with the community's ust certify this information in Section	1 G.
SECTION F - PROPERTY	OWNER (OR DWNE	R'S REPRESENTATIVE) CERTIFICATION	
The property owner or owner's authorized representations of the community-issued BFE) or Zone AO must sign he	entative who complete	s Sections A. B. and E for Sections A. B. and E are	r Zone A (without a FEMA-issued or correct to the best of my knowledge	r e.
Property Owner or Owner's Authorized Represent	tative's Name			
Address		City	State ZIP Code	
Signature		Date	Telephone	
Comments				
-				
			Check here if attachme	ents.

ELEVATION CERTIFICATE Expiration Date: November 30, 2018 IMPORTANT: In these spaces, copy the corresponding information from Section A. FOR INSURANCE COMPANY USE Building Street Address (including Apt., Unit, Suite, and/or Bldg. No.) or P.O. Route and Box No. **Policy Number:** JOHN & EMOGENE SWITTER City **ZIP Code** State Company NAIC Number 11900 N. DERRINGER RD. 85653 SECTION G - COMMUNITY INFORMATION (OPTIONAL) The local official who is authorized by law or ordinance to administer the community's floodplain management ordinance can complete Sections A, B, C (or E), and G of this Elevation Certificate. Complete the applicable item(s) and sign below. Check the measurement used in Items G8-G10. In Puerto Rico only, enter meters. G1. The information in Section C was taken from other documentation that has been signed and sealed by a licensed surveyor. engineer, or architect who is authorized by law to certify elevation information. (Indicate the source and date of the elevation data in the Comments area below.) G2. A community official completed Section E for a building located in Zone A (without a FEMA-issued or community-issued BFE) or Zone AO. G3. The following information (Items G4-G10) is provided for community floodplain management purposes. G6. Date Certificate of G4. Permit Number G5. Date Permit Issued Compliance/Occupancy Issued New Construction Substantial Improvement G7. This permit has been issued for: G8. Elevation of as-built lowest floor (including basement) feet meters Datum of the building: feet meters Datum G9. BFE or (in Zone AO) depth of flooding at the building site: feet meters Datum G10. Community's design flood elevation: Title Local Official's Name Telephone Community Name Date Signature Comments (including type of equipment and location, per C2(e), if applicable)

FEMA Form 086-0-33 (7/15)

Replaces all previous editions.

Form Page 4 of 6

Check here if attachments.

BUILDING PHOTOGRAPHS

ELEVATION CERTIFICATE

See Instructions for Item A6.

OMB No. 1660-0008

Expiration Date: November 30, 2018

IMPORTANT: In these spaces, copy the corresponding information from Section A.			FOR INSURANCE COMPANY USE Policy Number:
Building Street Address (including Apt., U JOHN & EMOGENE SWITTER			
A:-	State	ZIP Code	Company NAIC Number
City	Othic		Company is a citation

If using the Elevation Certificate to obtain NFIP flood insurance, affix at least 2 building photographs below according to the instructions for Item A6. Identify all photographs with date taken; "Front View" and "Rear View"; and, if required, "Right Side View" and "Left Side View." When applicable, photographs must show the foundation with representative examples of the flood openings or vents, as indicated in Section A8. If submitting more photographs than will fit on this page, use the Continuation Page.




Photo One

Photo One Caption

Clear Photo One




Photo Two

Photo Two Caption

Clear Photo Two

BUILDING PHOTOGRAPHS

Continuation Page

OMB No. 1660-0008 Expiration Date: November 30, 2018

IMPORTANT: In these spaces, copy the corresponding information from Section A. FOR INSURANCE COMPANY USE Building Street Address (including Apt., Unit, Suite, and/or Bldg. No.) or P.O. Route and Box No. **Policy Number:** JOHN & EMOGENE SWITTER City State **ZIP Code** Company NAIC Number Arizona 85653 11900 N. DERRINGER RD.

If submitting more photographs than will fit on the preceding page, affix the additional photographs below. Identify all photographs with: date taken; "Front View" and "Rear View"; and, if required, "Right Side View" and "Left Side View." When applicable, photographs must show the foundation with representative examples of the flood openings or vents, as indicated in Section A8.



Photo Three Caption

ELEVATION CERTIFICATE

Clear Photo Three




Photo Four

Photo Four Caption

Clear Photo Four