J.S. DEPARTMENT OF HO ederal Emergency Manage lational Flood Insurance Pro		RITY ELE	ATION CE		and tona	Hn 415/13	OMB No. 1660-0008 Expires March 31, 2012
A CONTRACTOR OF	1. 1. 1.	SECT	TION A - PROPE	RTY INFORMA	TION		surance Company Use:
A1. Building Owner's Nam	e Eloisa Parra	A INCITADIST		no anniole		Policy	Number
A2. Building Street Addres 7635 W. Zorro Rd.	s (including Apt.,	PARTICIPACT REAL AND		(1) 151577 V	ipor = A	Compa	any NAIC Number
City Tucson		19.244	NA PSTAR	State AZ	and Pearl	ZIP Code	85757
A3. Property Description (Tax Code 210-41-0840	Lot and Block Nur Township			cription, etc.)	sen la	structure	Louissi S
 A4. Building Use (e.g., Re A5. Latitude/Longitude: La A6. Attach at least 2 photo A7. Building Diagram Num A8. For a building with a c a) Square footage of b) No. of permanent enclosure(s) within c) Total net area of fl d) Engineered flood of 	It. <u>32.107287</u> ographs of the buinder rawlspace or encl crawlspace or encl crawlspace or encl nod openings in 1.0 foot above a ood openings in A	Lo Iding if the Certificat losure(s): the crawlspace or idjacent grade A8.b	ng. <u>-111.12838(</u>) obtain flood insura A9. For a bu a) Squ b) No. with c) Tota	_ Horizon ince. iliding with an are footage of of permanent in 1.0 foot abo al net area of f	attached gara	age: <u>N/A</u> sq ft s in the attached garage rade <u>N/A</u> sq in in A9.b <u>N/A</u> sq in
	SECT	TION B - FLOOD	INSURANCE RA	TE MAP (FIRM) INFORMA	TION	Removal Complete
B1. NFIP Community Nam Pima County / 040073		The second states of the	B2. County Name	A REAL PROPERTY OF		B3. State	AZ
B4. Map/Panel Number 04019C 2850	B5. Suffix	B6. FIRM Index Date 6-16-11	Effective/F	RM Panel Revised Date 6-11	B8. Floo Zone(s) A		Base Flood Elevation(s) (Zone AO, use base flood depth) 101
FIS Profile	FIRM	Community Determ in Item B9: NG\ rier Resources Syste	/D 1929 NA em (CBRS) area or CBRS C	her (Describe) VD 1988 Otherwise Protec OPA	Other (Descri	A)?	Adj. Nat. Grade (=100 f Yes 🕱 No
FIS Profile [311. Indicate elevation data 312. Is the building located Designation Date <u>N/4</u> C1. Building elevations are *A new Elevation Certif	FIRM um used for BFE in a Coastal Barr SECTIO based on: icate will be requi	Community Determ in Item B9: NGV rier Resources System N C - BUILDING Construction Drawin red when construction	ined Ott /D 1929 NA em (CBRS) area or CBRS C ELEVATION INF ngs* B on of the building is	her (Describe) VD 1988 Otherwise Protect OPA ORMATION (S wilding Under Corr a complete.	Other (Descri ted Area (OP, URVEY REC Instruction*	A)?	Yes X No
FIS Profile [311. Indicate elevation data 312. Is the building located Designation Date <u>N/2</u> C1. Building elevations are	FIRM	Community Determ in Item B9: NGV rier Resources System N C - BUILDING Construction Drawin red when construction with BFE), VE, V1-V specified in Item A7	ined Ott /D 1929 NA em (CBRS) area or CBRS C ELEVATION INF ngs* B on of the building is /30, V (with BFE), A	AVD 1988 Otherwise Protect OPA OPA ORMATION (S suilding Under Cors complete. AR, AR/A, AR/AE,	Other (Descritted Area (OP)	A)?	Yes X No
FIS Profile [311. Indicate elevation data 312. Is the building located Designation Date <u>N/4</u> C1. Building elevations are *A new Elevation Certif C2. Elevations – Zones A1- below according to the	FIRM in a Coastal Barr in a Coastal Barr SECTIO based on: icate will be requi A30, AE, AH, A (building diagram HANG	Community Determ in Item B9: NGV rier Resources System N C - BUILDING Construction Drawin red when construction with BFE), VE, V1-V specified in Item A7	ined Ott /D 1929 NA em (CBRS) area or CBRS C ELEVATION INF ngs* B on of the building is /30, V (with BFE), A	AVD 1988 Otherwise Protect OPA ORMATION (S wilding Under Cors complete. AR, AR/A, AR/AE, turn as the BFE. Vertical Datum	Other (Descrited Area (OP) URVEY REC Instruction* AR/A1-A30, 2	A)?	Yes X No ed Construction). Complete Items C2.a-h
 FIS Profile Indicate elevation data Is the building located Designation Date <u>N/4</u> Is the building located Is the building located Designation Date <u>N/4</u> Building elevations are *A new Elevation Certif Elevations – Zones A1- below according to the Benchmark Utilized Conversion/Comments a) Top of bottom floot b) Top of the next his c) Bottom of the lowed d) Attached garage (e) Lowest elevation of (Describe type of f) Lowest adjacent (FIRM Im used for BFE in a Coastal Barra SECTIO based on: icate will be requi A30, AE, AH, A (building diagram A A V C r (including baser gher floor est horizontal strut top of slab) of machinery or ex- equipment and loo finished) grade ne	Community Determ in Item B9: NGV rier Resources System N C - BUILDING Construction Drawin red when construction with BFE), VE, V1-V specified in Item A7 = 100 ft.	ined Ott /D 1929 NA em (CBRS) area or CBRS CBRS C ELEVATION INF ngs* B on of the building is /30, V (with BFE), A . Use the same da r enclosure floor) _ ones only) he building	her (Describe) $VD 1988$ \checkmark Otherwise Protection OPA ORMATION (Souther Construction of the complete organization of the complete AR, AR/A, AR/AE, the complete AR, AR/A, AR/AE, the complete $AR, AR/A, AR/AE, the complete AR, AR/A, AR/A, AR/AE, the complete AR, $	Other (Descrit ted Area (OP) URVEY REC Instruction* AR/A1-A30, A AR/A1-A30, A L Check the mea X feet	A)?	ed Construction). Complete Items C2.a-h
 FIS Profile FIS Profile Indicate elevation data Is the building located Designation Date <u>N/4</u> Building elevations are *A new Elevation Certific Elevations – Zones A1: below according to the Benchmark Utilized Conversion/Comments a) Top of bottom floot b) Top of the next his c) Bottom of the lowed d) Attached garage (e) Lowest elevation of the lowed f) Lowest adjacent (g) Highest adjacent (FIRM Im used for BFE in a Coastal Barra SECTIO based on: based on: icate will be requi A30, AE, AH, A (building diagram A A V C = r (including baser gher floor est horizontal strutor of slab) of machinery or ex- equipment and loo finished) grade ne (finished) grade ne grade at lowest elector and a lowest elector based on the structor of slab the structor of slab box finished by grade ne grade at lowest elector based on the structor of the structor based on the structor of the structor the structor of slab box finished by grade ne grade at lowest elector based on the structor the structor of the structor the structor of the structor the structor	Community Determ in Item B9: NGV rier Resources Syste N C - BUILDING Construction Drawin red when construction with BFE), VE, V1-V specified in Item A7 = 100 A.	ined Ott /D 1929 NA em (CBRS) area or CBRS CBRS C ELEVATION INF ngs* B on of the building is /30, V (with BFE), A . Use the same da r enclosure floor) _ ones only) he building) airs, including	her (Describe) VD 1988 \checkmark Otherwise Protect OPA ORMATION (S iuiding Under Cors complete. AR, AR/A, AR/AE, turn as the BFE. Vertical Datum \sim 100 0 0 103 5 NIA NIA NIA 103 5 079 2 99 5	Other (Descrit ted Area (OP. URVEY REC Instruction* AR/A1-A30, A AR/A1-A30, A L1 Check the mea X feet X feet X feet X feet X feet	A)?	Yes X No ed Construction D. Complete Items C2.a-h d. rto Rico only) rto Rico only) rto Rico only) rto Rico only) rto Rico only) rto Rico only) rto Rico only)
 FIS Profile FIS Profile Indicate elevation data Is the building located Designation Date <u>N/4</u> Building elevations are *A new Elevation Certific Elevations – Zones A1- below according to the Benchmark Utilized Conversion/Comments a) Top of bottom floot b) Top of the next his c) Bottom of the lowed d) Attached garage (e) Lowest elevation a (Describe type of f) f) Lowest adjacent (g) Highest adjacent (FIRM Im used for BFE in a Coastal Barra SECTIO based on: based on: icate will be requi A30, AE, AH, A (building diagram AAV 6 r (including baser gher floor est horizontal struttop of slab) of machinery or ex- equipment and loof finished) grade ne (finished) grade ne (finished) grade ne (finished) grade ne (finished) grade ne	Community Determ in Item B9: NGV rier Resources Syste N C - BUILDING Construction Drawin red when construction with BFE), VE, V1-V specified in Item A7 - 100 fl. Vorie ment, crawlspace, on ctural member (V Zo quipment servicing to cation in Comments ext to building (LAG) ext to building (HAG evation of deck or st	ined Ott /D 1929 NA em (CBRS) area or CBRS CBRS C ELEVATION INF ngs* B on of the building is /30, V (with BFE), / . Use the same da r enclosure floor) _ ones only) he building) airs, including d to indicate highest and is	her (Describe) VD 1988 \checkmark Otherwise Protection OPA OPA ORMATION (S wilding Under Cors complete. AR, AR/A, AR/AE, turn as the BFE. Vertical Datum O 100 0 103 5 NJA NJA NJA 103 5 Q Q Q Q Q Q Q Q Q Q Q Q Q	Other (Descritted Area (OP) URVEY REC Instruction* AR/A1-A30, A AR/A1-A30, A L Check the mea X feet X feet	A)?	Yes X No ed Construction D. Complete Items C2.a-h d. rto Rico only) rto Rico only)
 FIS Profile Indicate elevation data Is the building located Designation Date <u>N/4</u> State building elevations are <u>*A new Elevation Certif</u> Elevations – Zones A1: below according to the Benchmark Utilized <u>Conversion/Comments</u> a) Top of bottom floo b) Top of the next his c) Bottom of the lowed d) Attached garage (e) Lowest elevation of the lowed f) Lowest adjacent (g) Highest adjacent (FIRM SECTIO in a Coastal Barr SECTIO based on: based o	Community Determ in Item B9: NGV rier Resources Syste NC - BUILDING Construction Drawin red when construction with BFE), VE, V1-V specified in Item A7 - 100 fd. Vor e ment, crawlspace, ou ctural member (V Zo quipment servicing to cation in Comments ext to building (LAG) ext to building (LAG) ext to building (HAG evation of deck or st th above grade, it is require ON D - SURVEYC by a land surveyor, this Certificate repro- be punishable by fine	ined Otti /D 1929 NA em (CBRS) area or CBRS CBRS C ELEVATION INF ngs* B on of the building is /30, V (with BFE), A . Use the same da . Ones only) he building 	Image: Arrow of the construction o	Other (Descritted Area (OP) URVEY REC Instruction* AR/A1-A30, A AR/A1-A30, A AR/A1-A30, A Check the mea Struction* AR/A1-A30, A Struction* AR/A1-A30, A AR/A1-A3	A)?	Yes X No ed Construction D. Complete Items C2.a-h d. rto Rico only) rto Rico only)
 ☐ FIS Profile B11. Indicate elevation data B12. Is the building located Designation Date N/A Building elevations are *A new Elevation Certific Cartification according to the Benchmark Utilized Conversion/Comments a) Top of bottom floot b) Top of the next his c) Bottom of the lowed d) Attached garage (e) Lowest elevation of the lowed d) Attached garage (e) Lowest elevation of floots type of floots the type of floots the type of floots type of floots the type of floots the type of floots the type of floots the type of floots ty	FIRM SECTIO	Community Determ in Item B9: NGV rier Resources Syste NC - BUILDING Construction Drawin red when construction with BFE), VE, V1-V specified in Item A7 - 100 A. Vor e. Ment, crawlspace, ou ctural member (V Zo quipment servicing t cation in Comments ext to building (LAG) ext to building (HAG evation of deck or st th above grade, it is require ON D - SURVEYC by a land surveyor, this Certificate repro- be punishable by find- in back of form.	ined Otti /D 1929 NA em (CBRS) area or CBRS CBRS C ELEVATION INF ngs* B on of the building is /30, V (with BFE), A . Use the same da r enclosure floor) - ones only) he building) airs, including b) airs, including (to indicate highest and to DR, ENGINEER, engineer, or archite e or imprisonment of Were latitude and licensed land sur	Image: Arrow of the section of the	Other (Descritted Area (OP) URVEY REC Instruction* AR/A1-A30, A AR/A1-A30, A AR/A1-A30, A Check the mea Teet Teet Teet Teet Teet Teet Teet Te	A)?	Yes X No ed Construction b. Complete Items C2.a-h d. rto Rico only) rto Rico only (rto Rico only (
 ☐ FIS Profile E11. Indicate elevation data Is the building located Designation Date N/A E1. Building elevations are *A new Elevation Certific Elevations – Zones A1- below according to the Benchmark Utilized Conversion/Comments a) Top of bottom floo b) Top of the next hig c) Bottom of the lowe d) Attached garage (e) Lowest elevation (Describe type of f) f) Lowest adjacent (g) Highest adjacent (g) Highest adjacent any false [A Check here if commerced 	FIRM SECTIO	Community Determ in Item B9: NGV rier Resources Syste NC - BUILDING Construction Drawin red when construction with BFE), VE, V1-V specified in Item A7 - 100 A. Vor e. Ment, crawlspace, on ctural member (V Zo quipment servicing t cation in Comments ext to building (LAG) ext to building (LAG) ext to building (LAG) ext to building (HAG evation of deck or st th above grade, it is require ON D - SURVEYO by a land surveyor, this Certificate repro- be punishable by find in back of form.	ined Otti /D 1929 NA em (CBRS) area or CBRS area or CBRS CBRS C ELEVATION INF ngs* B on of the building is /30, V (with BFE), A . Use the same da . Ones only) he building 	Image: Arrow of the complete in the second of the complete in the complete in the second of the complete in the complete	Other (Descritted Area (OP) URVEY REC Instruction* AR/A1-A30, A AR/A1-A30, A AR/A1-A30, A Check the mea Teet Teet Teet Teet Teet Teet Teet Te	A)?	Yes X No ed Construction b. Complete Items C2.a-h d. rto Rico only) rto Rico only (rto Rico only (
 ☐ FIS Profile [11. Indicate elevation data [12. Is the building located Designation Date N/A [13. Building elevations are *A new Elevation Certific [22. Elevations – Zones A1: below according to the Benchmark Utilized [23. Conversion/Comments [24] Top of bottom flood [25] Top of bottom flood [26] Top of bottom flood [27] Top of bottom flood [28] Top of bottom flood [29] Top of the next high [20] Bottom of the lowed [21] Attached garage ([22] Elevations - Zones A1: below according to the Benchmark Utilized [23] Top of bottom flood [33] Top of bottom flood [42] Dowest elevation of (Describe type of f) Lowest elevation of (Describe type of f) Lowest adjacent ([33] Highest adjacent ([34] Highest adjacent ([35] Structural support This certification is to be so information. I certify that to I understand that any false [35] Check here if comment Certifier's Name	FIRM SECTIO	Community Determ in Item B9: NGV rier Resources Syste NC - BUILDING Construction Drawin red when construction with BFE), VE, V1-V specified in Item A7 - 100 fd. Vor e ment, crawlspace, ou ctural member (V Ze quipment servicing to cation in Comments ext to building (LAG) ext to building (LAG) ext to building (HAG evation of deck or st th above grade, it is require ON D - SURVEYC by a land surveyor, this Certificate repro- be punishable by fine in back of form.	ined Otti /D 1929 NA em (CBRS) area or CBRS area or CBRS CBRS C ELEVATION INF ngs* B on of the building is /30, V (with BFE), A . Use the same da . Ones only) the building . Dr. ENGINEER, engineer, or architu esents my best effice or imprisonment of Were latitude and licensed land sur	Image: Arrow of the section of the	Other (Descritted Area (OP) URVEY REC Instruction* AR/A1-A30, A AR/A1-A30, A AR/A1-A30, A Check the mea Teet Teet Teet Teet Teet Teet Teet Te	A)?	Yes X No ed Construction b. Complete Items C2.a-h d. rto Rico only) rto Rico only Rico Allo Allo Allo Allo Allo Allo Allo Al

FEMA Form 81-31, Mar 09

Replaces all previous editions

*13 APR 1 243:37 A

See reverse side for continuation.

FPUP# 10-201E P 10	0 CP 02117			1.1.1.1	LE. T. HULLES
	s, copy the corresponding inform			-	or Insurance Company Use:
Building Street Address (including A 635 W. Zorro Rd.	Apt., Unit, Suite, and/or Bldg. No.) or P.C		24 July of the		olicy Number
City Tucson	StateAZ	Second A-	ZIP Cod 85757	e Co	ompany NAIC Number
SECTIO	ON D - SURVEYOR, ENGINEER, C	OR ARCHITECT	CERTIFICATION	(CONTIN	IUED)
Copy both sides of this Elevation Ce	ertificate for (1) community official, (2) in	surance agent/co	mpany, and (3) build	ling owner.	
Comments The lowest service equip ghest adjacent natural grade is Lowest 57	ment (C3.e) is the <u>Heater/Wak</u> m 100.0 4. Lowest adjacent na Fructura) Member =		99.2-14 74-		is/are above this elevation.
Signature	studi base of a second second	Date	4-1-13		
	LEVATION INFORMATION (SURV	EX NOT REOL	-		Check here if attachment
SECTION E FBUILDING EL	LEVATION INFORMATION (SURV	ET NUT REQU	IRED) FOR ZONE	AUAND	ZONE A (WITHOUT BEE)
 grade (HAG) and the lowest a a) Top of bottom floor (includi b) Top of bottom floor (includi E2. For Building Diagrams 6-9 wit (elevation C2.b in the diagram E3. Attached garage (top of slab) E4. Top of platform of machinery 	ing basement, crawlspace and closur ing basement, crawlspace of closur th permanent flood openings proved ins) of the building is feet me and/or equipment servicing the buildin pth_number is available, is the top of the) is) is Section A Items] feet meter bove or is bottom floor elev	eet meters eet meters a r 9 (see page ove or 1 bely be HAG. fe meters ated in accordance v	above above above as 8-9 of Ins below the H above	or below the HAG. or below the LAG. structions), the next higher floor AG.
ordinance? Yes No					
the second s	ON F - PROPERTY OWNER (OR C		The second second second second		
	norized representative who completes Set tatements in Sections A, B, and E are co			t a FEMA-is	ssued or community-issued BFE)
Property Owner's or Owner's Autho			The street	11111	A CONTRACTOR OF A DESC
Address		City	s	itate	ZIP Code
Signature		Da	T	elephone	
Comments		11			
					Check here if attachme
	SECTION G - COMMUNI		ON (OPTIONAL)	2 2 1	
and G of this Elevation Certificate. C 1. The information in Section is authorized by law to certificate. C 2. A community official complete to the community official complete to the certificate complete to th	y law or ordinance to administer the com complete the applicable item(s) and sign C was taken from other documentation lify elevation information. (Indicate the s leted Section E for a building located in a litems G4-G9) is provided for community	below. Check th that has been sig source and date o Zone A (without a	e measurement user ned and sealed by a f the elevation data i FEMA-issued or con	d in Items G licensed su n the Comm	8 and G9. Irveyor, engineer, or architect wh ients area below.)
G4. Permit Number 10-201E	G5. Date Permit Issued	G	Date Certificate C	of Complian	ce/Occupancy Issued
 This permit has been issued for Elevation of as-built lowest floor BFE or (in Zone AO) depth of floor Community's design flood elevation 	r (including basement) of the building looding at the building site	tantial Improveme	feet me	eters (PR) eters (PR) eters (PR)	Datum Datum Datum
Local Official's Name		Title			
Community Name	1999 - 1999 - 1999 - 1999 - 1999 - 1999 - 1999 - 1999 - 1999 - 1999 - 1999 - 1999 - 1999 - 1999 - 1999 - 1999 - Na	Telepho	ne		x
Signature		Date			
The state of the s					
Comments AVIO			111. 11.		- Stronger
Contraction of the second second	m 11/2 20 2571/	2	i lornevel i		171.012527

FEMA Form 81-31, Mar 09

Replaces all previous editions

4


Building Photographs

10-201E

See Instructions for Item A6.

				For Insurance Company Use:	
Building Street Address (including Apt., Unit, Suite, and/or Bldg. No.) or P.O. Route and Box No.				Policy Number	
7635 W. Zorro Rd.					
City	State	47	ZIP Code	Company NAIC Number	
Tucson		AL	85757		


If using the Elevation Certificate to obtain NFIP flood insurance, affix at least building photographs below according to the instructions for Item A6. Identify all photographs with: date taken; "Front View" and "Rear View"; and, if required, "Right Side View" and "Left Side View." If submitting more photographs than will fit on this page, use the Continuation Page on the reverse.



Building Photographs See Instructions for Item A6.

				For Insurance Company Use:
Building Street Address (including Apt., Unit, Suite, and/or Bldg. No.) or P.O. Route and Box No.				Policy Number
7635 W. Zorro Rd.				
City	State	AZ	ZIP Code	Company NAIC Number
Tucson		AL	85757	

If using the Elevation Certificate to obtain NFIP flood insurance, affix at least building photographs below according to the instructions for Item A6. Identify all photographs with: date taken; "Front View" and "Rear View"; and, if required, "Right Side View" and "Left Side View." If submitting more photographs than will fit on this page, use the Continuation Page on the reverse.




10-201E

Building Photographs See Instructions for Item A6.

				For Insurance Company Use:		
Building Street Address (including Apt., Unit, Suite, and/or Bldg. No.) or P.O. Route and Box No.				Policy Number		
7635 W. Zorro Rd.				State of the state of the		
City Tucson	State	AZ	ZIP Code 85757	Company NAIC Number		

If using the Elevation Certificate to obtain NFIP flood insurance, affix at least building photographs below according to the instructions for Item A6. Identify all photographs with: date taken; "Front View" and "Rear View"; and, if required, "Right Side View" and "Left Side View." If submitting more photographs than will fit on this page, use the Continuation Page on the reverse.



10-201E