ELEVATION CERTIFICATE

OMB No. 1660-0008

Federal Er	ARTMENT OF HOM mergency Manager flood Insurance Pro	ment Agency	A 200	5388 17051716	SERTIFICA structions on p	124,821101	3/29	OMB No Expires	March 31, 2012	
		10000	SECT	ION A - PROF	PERTY INFORM	IATION		For Insurance Co	mpany Use:	
A1. Buil	ding Owner's Name	Schuler And	row & Iulio					Policy Number		
	Building Street Address (including Apt., Unit, Suite, and/or Bldg. No.) or P.O. Route and Box No. N. Edison Ct.						210.0	Company NAIC Number		
City			AND STEEL STEEL	Man .	State AZ	24,00	ZIF	Code 85749	modern is binearched	
	perty Description (L		bers, Tax Parcel No		escription, etc.)	455 551 34	T TOPO			
	e 205-52-019P	Township 1		E Section 06				15' W1255.69'	Lot 4	
A5. Lati A6. Atta A7. Buil A8. For a) b)	tude/Longitude: La	graphs of the build ber Brawlspace or enclocerawlspace or encloced openings in the 1.0 foot above according in Architecture.	ding if the Certificate sure(s): closure(s) he crawlspace or ljacent grade 8.b	ng. <u>-110.7517.</u>	A9. For a a) Sc b) No wi c) To	building with quare footage b. of perman thin 1.0 foot otal net area	an attache e of attache ent flood op above adja of flood op	ed garage penings in the atta cent grade enings in A9.b	NA sqft	
	minutum ed a	SECT	ION B - FLOOD I	NSURANCE F	RATE MAP (FIR	M) INFORI	MATION			
	Community Name	& Community Nu	ımber	B2. County Nam	e Pima Coun	ity	B3	3. State AZ	014500 = 1	
B4. Map/Panel Number B5. Suffix D4019C 2307 L		forms a page and	B6. FIRM Index Date 6-16-11	Effective/Revised Date Zone(s)			e(s)		Elevation(s) (Zone se flood depth)	
	ling elevations are	based on:	Construction Drawinged when construction	gs*	Building Under Co			Finished Constru	ction	
C2. Eleva	ations - Zones A1-	A30, AE, AH, A (w building diagram s	rith BFE), VE, V1-V3 pecified in Item A7.	30, V (with BFE)	, AR, AR/A, AR/AI	1979	NGVI			
Conv	version/Comments	VERTCOM C	onversion-	To 19881	JAVD RAIS		ATION	+ ZIZIF	eet to 1988 is	
					bully a bus orbits	Check the n				
05705			ent, crawlspace, or	enclosure floor)	111	A feet		(Puerto Rico on	**	
	Top of the next hig		tural mambar (V/ 7a)	lydno only)	NA MA	X feet		s (Puerto Rico on s (Puerto Rico on	**	
	Attached garage (t		tural member (V Zoi	nes only)	NA	X feet		s (Puerto Rico on	7.7	
			uipment servicing th	e building	2610 58	X feet	-	(Puerto Rico on	the same of the sa	
	(Describe type of e	quipment and loca	ation in Comments)	30	71.00 60			45		
			t to building (LAG)		7608 60	X feet	=	s (Puerto Rico on s (Puerto Rico on		
			xt to building (HAG) vation of deck or sta		2608 72	X feet		s (Puerto Rico on	**	
,	structural support	When B.9 is a depth	above grade, it is required	to indicate highest and	lowest NATURAL grad	e in Section D Co	omments			
			N D - SURVEYO						277 224 10	
informat	ion. I certify that th	e information on t	y a land surveyor, e his Certificate repre- punishable by fine	sents my best e	fforts to interpret ti	he data avail	lable.	(RED	LAND SU	
Che	ck here if comment	s are provided on	back of form.	Were latitude a licensed land si	nd longitude in Se urveyor? Ye			JEFE	MARK O	
Certifier'	's Name JEFF	ANDERSO		RLS 21	License Number			AND	ERSON	
0	WNEIZ			ND SURVEY	4			- Was 81G	NED /	
Address Signatur	05,5. Vo	RACK LANE	City Date		State A Z Telephone	ZIP Code	748	_	VAUS B	
	14/11/1	Melrean	3/29/12		20-296-90	083		- 14/	M. T.	
FEMA F	orm 81-31, Mar 0	9	Se	ee reverse side	for continuation	n.		Replaces all	previous editions	


Replaces all previous editions

FPUP# 10-508ER P 10 CP 06578

Duilding Chant Address (to Late A	copy the corresponding inform			The second secon	or Insurance Company Use:
Building Street Address (including Api 090 N. Edison Ct.	t., Unit, Suite, and/or Bldg. No.) or P.	.O. Route and Bo	x No.	P	olicy Number
Tucson	State	Z		IP Code C	ompany NAIC Number
SECTION	N D - SURVEYOR, ENGINEER,	OR ARCHITEC	T CERTIFIC	ATION (CONTI	NUED)
	tificate for (1) community official, (2)				
comments The lowest service equipments adjacent natural grade is	ent (C3.e) is the ACUNIT a 07.55 Lowest adjacent i				is/are above this elevation
1110	CONTRACTOR TO A PART OF THE SAME OF THE SAME	//	State Linear	Al phier	mil decade the shear
If Untersen	3	1	abit norther	The Principality	mines of the second
signature //		Date			Check here if attachmen
SECTION E - BUILDING ELE	EVATION INFORMATION (SUR	VEY NOT REQ	UIRED) FOR	ZONE AO AND	
E5. Zone AO only: If no flood depth ordinance? Yes No	grade, if available. Check the measure the following and check the appropriate the following and check the appropriate the following and check the appropriate the following basement, crawlspace of permanent flood openings properties of the building is a feet meand or equipment servicing the building in the following in the foll	surement used. It oriate boxes to short it is It	pet	meters above meters above meters above meters above meters above pages 8-9 of In or below the H AG. meters above meters above meters above meters below the H AG. meters below the H AGC. meters below	e or below the highest adjacent or below the HAG. or below the LAG. structions), the next higher floor IAG. e or below the HAG. nmunity's floodplain managemen
100 - 3 0 to 11 - Sq. 100 - 37 (100 -		-		and the same	St. Commission of the Commissi
	erica della semina	Rund Egins sill a	NU TA MIST	DESCRIPTION OF THE PARTY	Check here if attachm
is authorized by law to certify A community official complet	SECTION G - COMMUN law or ordinance to administer the co mplete the applicable item(s) and sig c was taken from other documentation y elevation information. (Indicate the ted Section E for a building located in ems G4-G9) is provided for communi	ommunity's floodp in below. Check in that has been s source and date in Zone A (without	lain managementhe measurement igned and sealed of the elevation a FEMA-issued	nt ordinance can int used in Items (ad by a licensed s data in the Com d or community-is:	68 and G9. urveyor, engineer, or architect w nents area below.)
3. The following information (Ite	G5. Date Permit Issued	10	G6. Date Certif	icate Of Complian	ce/Occupancy Issued
The second secon	Man Mad And	Kar			
G4. Permit Number	New Construction ☐ Sub	ostantial Improver		Talkanda kesa	Control of the Contro
64. Permit Number 10-508ER 7. This permit has been issued for: 8. Elevation of as-built lowest floor ((including basement) of the building	estantial Improver	feet	meters (PR)	Datum
This permit has been issued for: Elevation of as-built lowest floor (BFE or (in Zone AO) depth of floor	(including basement) of the building oding at the building site	ostantial Improver	_ feet feet	meters (PR)	Datum
. This permit has been issued for: . Elevation of as-built lowest floor (. BFE or (in Zone AO) depth of floor	(including basement) of the building oding at the building site	ostantial Improver	feet		
4. Permit Number 10-508ER This permit has been issued for: Elevation of as-built lowest floor (BFE or (in Zone AO) depth of floo Community's design flood elevation	(including basement) of the building oding at the building site	ostantial Improver	_ feet feet	meters (PR)	Datum
7. This permit has been issued for: 3. Elevation of as-built lowest floor (9. BFE or (in Zone AO) depth of floor (10. Community's design flood elevation of the control o	(including basement) of the building oding at the building site		feet feet	meters (PR)	Datum
64. Permit Number 10-508ER 7. This permit has been issued for: 3. Elevation of as-built lowest floor ((including basement) of the building oding at the building site	Title	feet feet	meters (PR)	Datum
24. Permit Number 10-508ER 2. This permit has been issued for: 3. Elevation of as-built lowest floor (3. BFE or (in Zone AO) depth of floor (3. Community's design flood elevation ocal Official's Name Community Name Signature	(including basement) of the building oding at the building site	Title	feet feet	meters (PR)	Datum
7. This permit has been issued for: 3. Elevation of as-built lowest floor (a). BFE or (in Zone AO) depth of floor (b). Community's design flood elevation. 10. Official's Name Community Name	(including basement) of the building oding at the building site	Title	feet feet	meters (PR)	Datum

NW SIDE





WEST SIDE

North SIDE







North & EAST SIDE

N. W. CORNERS



WEST SIDE





SOUTH SIDE


AC UNIT ON EAST SIDE






SOUTH EAST SIDE

South SIDE





AC UNIT ON EAST SIDE



3/29/12 NEW A.C. PHOTO JMA

