ELEVATION CERTIFICATE

IMPORTANT: Follow the instructions on pages 1-9.

OMB No. 1660-0008 Expiration Date: July 31, 2015

		SECTIO	NA - PROPERT	Y INFORM	TION		FOR INSURA	NCE CO	MPANY U	SE
A1. Building Owner's Name Amity Foundation						Policy Number:				
Amity Foundation A2. Building Street Address (including Apt., Unit, Suite, and/or Bldg. No.) or PO. Route and Box No. 0500 E. Tanque Verde Rd. Bldg 47						Company NAIC Number:				
City Tucson	that blug th			State AZ		Z	IP Code 85	749		
A3. Property Description ax Code 133-01-025A	Township	14S Range 15	5E Section 01	cription, etc.)					1	
A4. Building Use (e.g., R A5. Latitude/Longitude:	esidential, Non-F	esidential, Addition,	Accessory, etc.)	ommercial	Buildi	ng				
A6. Attach at least 2 pho	otographs of the						Datum: 🗌 N	AD 192	27 🕅 N	AD 1983
 A7. Building Diagram Nu A8. For a building with a 		nclosure(s):		A9. For	a buildi	ng with an att	ached garage	e:		
a) Square footage o			N/A sq			footage of att			N/A	sq ft
 b) No. of permanent enclosure(s) with 	in 1.0 foot above	e adjacent grade	N/A N/A		within 1	r of permanen .0 foot above	aujacent gra	ide		
 c) Total net area of d) Engineered flood 	the second se	the second se	sq			et area of floor			N/A	sq in
d) Engineered flood	openings? L	Yes Z No		0)	cngine	ered flood ope	enings?] Yes	No No	
	SEC	TION B - FLOOD					N			
B1. NFIP Community Nam Pima County / 040073	ne & Community	Number	B2. County	Name Pima	Count	y		B3. 9	State AZ	
B4. Map/Panel Number	B5. Suffix	B6. FIRM Index D	ate 87. FIRM P Revise	anel Effective, d Date		Flood Zone(s		use bas	Elevation se flood de	
04019C 2307	M	9-28-12	9.	-28-12		AE		259	5.4	
B10. Indicate the source of					Rick	Eng. drain	age report	10/7/	2010 P12	209-056
D	_	nunity Determined	Other/Source:		11.					
B11. Indicate elevation da				NAVD 1988	_	Other/Source	8		I. Grade	-(=100 i
B12. Is the building locate Designation Date:			THE REPORT OF THE	r Utherwise Pr	otecteo	Area (UPA)?	L res [No		
Designation Date:	/		LIUPA	100 June 100	-	-11	6.5.53			
	SECTI	ON C - BUILDING	ELEVATION IN	ORMATION	(SUR	VEY REQUIR	RED)			
	rtificate will be re	Construction D equired when constru	uction of the buildin	-			Finished (
C2. Elevations – Zones A C2.a–h below accord Benchmark Utilized:	ding to the buildi	ng diagram specified	in Item A7. In Puer	to Rico only, e	nter me			omplete	e items	
Indicate elevation da					929 🕷	NAVD 1988	Other/So	urce:		-
Datum used for build				FE.			easurement			
a) Top of bottom floo	or (including bas	ement, crawlspace, o	or enclosure floor)	.2	599.0	T feet				
b) Top of the next hi				-10.03	N/A	X feet	_			
	-	tructural member (V	Zones only)		N/A	X feet				
d) Attached garage		ing to the			N/A	X feet	meter	S		
e) Lowest elevation	of machinery or	equipment servicing location in Comment			598.8	X feet	_ meter	s		
f) Lowest adjacent	(finished) grade	next to building (LAG)		598.1	X feet	meter	S		
g) Highest adjacent	(finished) grade	next to building (HAC	5)	23	599.0	X feet		S		
		elevation of deck or s	stairs, including		N/A	X feet	meter	S		
structural suppor	When B.9 is a d	epth above grade, it is requi	red to indicate highest and	lowest NATURAL	grade in S	ection D Comment	5			
	SEC	TION D - SURVEY	OR, ENGINEER,	OR ARCHIT	ECT C	ERTIFICATI	ON	1	11	-
This certification is to be s information. I certify that th I understand that any false I Check here if comments	he information or statement may l s are provided or	this Certificate repre- be punishable by fine back of form.	esents my best effor or imprisonment un Were latitude and l	ts to interpret nder 18 U.S. Co ongitude in Se	the data ode, Sec	a available. tion 1001. provided by a	tion		E LAND	LIPLE DR
Certifier's Name Doug Schneider			licensed land surve	Licens	e Numbe			DC	17479 UCLAS	E.
Title Survey Manager/Ass	ociate		Company Name Rick Engineeri	ng Co.				SC	Signed	14/
Address 3945 E. Ft. Lowell R Signature	td. Ste 111		City Tucson	State /	AZ	ZIP Code 85712		RI	ONA U	Si
logh	a	~	4/19/19	relepho	(520) 795-1000	1	Skoi	res 612	1016

FEMA Form 086-0-33 (7/12)

See reverse side for continuation.

Replaces all previous editions.

FPUP# 11-201E P 12 CP 02808

ELEVATION CERTIFICATE, page 2

IMPORTANT: In these spaces, copy the corresponding information from Section A. Building Street Address (including Apt., Unit, Suite, and/or Bldg. No.) or P.O. Route and Box No. 0500 E. Tanque Verde Rd. Bldg 47				FO	FOR INSURANCE COMPANY USE			
				Policy Number:				
City Tucson State AZ ZIP Code 85749					Company NAIC Number:			
SECTION D -	- SURVEYOR, ENGINEER, OF	ARCHITECT CI	ERTIFICAT	ION (CONT	INUED)			
Copy both sides of this Elevation Certificate	e for (1) community official, (2) ins	surance agent/com	pany, and (3) building ow	ner.			
Comments Lowest service equipment in C2.	e) is the air conditioning condense	r and all other equip	oment is abo	we this elevat	ion.			
Signature , Vory 4 Car	Longito Longitorio el	Date //	119/1	4	The second second second			
SECTION E - BUILDING ELEVAT	ION INFORMATION (SURVE)	Y NOT REQUIRE	D) FOR Z	ONE AO AN	D ZONE A (WITHOUT BFE)			
For Zones AO and A (without BFE), complete For Items E1–E4, use natural grade, if avail	e Items E1–E5. If the Certificate is able. Check the measurement us	s intended to suppo ed. In Puerto Rico d	ort a LOMA only, enter n	or LOMR-F rea	quest, complete Sections A, B,and (
E1. Provide elevation information for the fol grade (HAG) and the lowest adjacent gr		boxes to show whe	ether the ele	evation is abo	we or below the highest adjacent			
a) Top of bottom floor (including basem			☐ feet	meters	above or below the HAG.			
b) Top of bottom floor (including basem			□ feet	meters	above or below the LAG.			
E2. For Building Diagrams 6-9 with perman		ectin A Items 3 and	9 (see	pages 8-9 of	f Instructions),			
the next higher floor (elevation C2.b in			feet	meters	above or below the HAG.			
E3. Attached garage (top of slab) is			Det	meters	above or below the HAG.			
E4. Top of platform of machinery and/or eq	uipment servicing the building is		feet	meters	above or below the HAG.			
E5. Zone AO only: If no flood depth number ordinance? Yes No Unkn	is available, is the top of the bott own. The local official must certify				mmunity's floodplain management			
SECTION F -	PROPERTY OWNER (OR O	WNER'S REPRE	SENTATIV	E) CERTIFI	CATION			
The property owner or owner's authorized r	epresentative who completes Sec	tions A, B, and E fo	r Zone A (w		and the second se			
Zone AO must sign here. The statements in		to the best of my k	nowledge.	S. IT.				
Property Owner or Owner's Authorized Repr	esentative's Nan		Contierts					
Address		City	10.00	State	ZIP Code			
Signature		Date		Teleph	one			
Comments				1010 202	Contraction of the second			
Comments	OLDVARGE OND DANE D	Also and the same	and a sur	Unite allera	10 - optical estimation of the			
bailt treatment theod	state of the second second second	a any set of the skill i	10.9 mile 10		Check here if attachments			
etertan (11 " isa	SECTION G - COMMUNIT	Y INFORMATIO	N (OPTIO	NAL)	the second state and so and			
The local official who is authorized by law or G of this Elevation Certificate. Complete the								
 G1. ☐ The information in Section C was who is authorized by law to certify G2. ☐ A community official completed Se G3. ☐ The following information (Items 6) 	y elevation information. (Indicate action E for a building located in Z	the source and dat one A (without a FE	te of the ele MA-issued	evation data i or community	n the Comments area below.)			
G4. Permit Number 11-201E	G5. Date Permit Issued	Ge	5. Date Cert	ificate Of Cor	npliance/Occupancy Issued			
G7. This permit has been issued for: [New Construction Subst	antial Improvement	in the state	-	and a start and an end of the second second			
G8. Elevation of as-built lowest floor (inclu	uding basement) of the building:		feet		Datum			
G9. BFE or (in Zone AO) depth of flooding	at the building site:	· · · ·	feet	meters	Datum			
G10. Community's design flood elevation:			feet	meters	Datum			
Local Official's Name	nd set a sugar a princip. And the Ray	Title		10 R.166 11 12	and have a particular the provide the			
Community Name	te market et	Telephone			T and a			
Signature	and the second s	Date	12					
Comments	1007Fa	trend and a start						
Mar Alice Trans	TARA PARA	- A						
The grant is a	and our and the second	3 of estim						
	IODA - Brook				Check here if attachments			
EENA Form 086 0 22 (7/12)					Penlaces all previous editio			

FEMA Form 086-0-33 (7/12)

ς.

2.4

11-201E


ELEVATION CERTIFICATE, page 3

BUILDING PHOTOGRAPHS


See Instructions for Item A6.

IMPORTANT: In these spaces, copy th	FOR INSURANCE COMPANY USE Policy Number:		
Building Street Address (including Apt. 10500 E. Tanque Verde Rd. Bld			
City Tucson	State ZIP Code AZ 85749	Company NAIC Number:	

If using the Elevation Certificate to obtain NFIP flood insurance, affix at least 2 building photographs below according to the instructions for Item A6. Identify all photographs with date taken; "Front View" and "Rear View"; and, if required, "Right Side View" and "Left Side View." When applicable, photographs must show the foundation with representative examples of the flood openings or vents, as indicated in Section A8. If submitting more photographs than will fit on this page, use the Continuation Page.



NORTH SIDE PHOTO 11/18/2014



SOUTH SIDE PHOTO 11/18/2014

FEMA Form 086-0-33 (7/12)

Replaces all previous editions.


11-201E ELEVATION CERTIFICATE, page 4

BUILDING PHOTOGRAPHS


Continuation Page

IMPORTANT: In these spaces, copy t	FOR INSURANCE COMPANY USE Policy Number:		
Building Street Address (including Apt 10500 E. Tanque Verde Rd. Blo			
City Tucson	State ZIP Code AZ 85749	Company NAIC Number:	

If submitting more photographs than will fit on the preceding page, affix the additional photographs below. Identify all photographs with: date taken; "Front View" and "Rear View"; and, if required, "Right Side View" and "Left Side View." When applicable, photographs must show the foundation with representative examples of the flood openings or vents, as indicated in Section A8.



EAST SIDE PHOTO 11/18/2014



WEST SIDE PHOTO 11/18/2014

FEMA Form 086-0-33 (7/12)

Replaces all previous editions.