FPUP# Insurance	289E			114	, bod
U.S. DEPARTMENT OF HOM Federal Emergency Manager National Flood Insurance Pro	nent Agency		ATION CERTIFICA Read the instructions on pa		OMB No. 1660-0008 Expires March 31, 2012
	grann		ON A - PROPERTY INFORMA	-	For Insurance Company Use:
A1. Building Owner's Name	Montova D	ebra & Martin			Policy Number
A2. Building Street Address 11140 N. Sandra Rd.			g. No.) or P.O. Route and Box No		Company NAIC Number
City Tucson	1.000 642	ar vansen s	State AZ	Z	IP Code 85742
A3. Property Description (L Tax Code 216-20-019D	ot and Block Nu Township		nber, Legal Description, etc.) Section 11	03762	THE ACONITIS LO
A5. Latitude/Longitude: Lat	32.408581 graphs of the buber awlspace or encorrawlspace or encorr	Long. Iding if the Certificate is losure(s): the crawlspace or idjacent grade A8.b 'es 'No	V/A sq ft a) Squ b) No. V/A with with V/A sq in c) Tota	Horizontal Da ance. uilding with an attack are footage of attac of permanent flood in 1.0 foot above ad al net area of flood openi	hed garage: hed garage A sq ft openings in the attached garage ljacent grade A sq in ngs? Yes No
B1. NFIP Community Name Pima County / 040073	& Community N	lumber B2	2. County Name Pima Count	y I	B3. State AZ
B4. Map/Panel Number 04019C 1065	B5. Suffix L	B6. FIRM Index Date 6-16-11	B7. FIRM Panel Effective/Revised Date 6-16-11	B8. Flood Zone(s) AO	B9. Base Flood Elevation(s) (Zone AO, use base flood depth) 1.0
FIS Profile III B11. Indicate elevation datu	FIRM m used for BFE n a Coastal Barn	Community Determine in Item B9: NGVD ier Resources System	1929	Other (Describe) <u>H</u> ted Area (OPA)?	lighest Adj. Nat. Grade (=100 ft)
C2. Elevations – Zones A1-A below according to the b Benchmark Utilized Hin Conversion/Comments	ased on: ate will be requi ate will be requi aso, AE, AH, A (uilding diagram <u>SHEST Adj</u>	Construction Drawings red when construction of with BFE), VE, V1-V30, specified in Item A7. U Accent Natural	of the building is complete. V (with BFE), AR, AR/A, AR/AE, lise the same datum as the BFE. Grade Vertical Datum	AR/A1-A30, AR/AH <i>HICHEST</i> <i>GFADE</i> AS theck the measurem	Finished Construction ARIAO. Complete Items C2.a-h AdjACENT NATURAL
b) Top of the next high	er floor	ctural member (V Zone	NIA	feet mete	ers (Puerto Rico only) ers (Puerto Rico only)

c)	Bottom	of the	e lowest	horizonta!	structural	member	(V	Zones	on

d) Attached garage (top of slab) Lowest elevation of machinery or equipment servicing the building e) (Describe type of equipment and location in Comments)

f) Lowest adjacent (finished) grade next to building (LAG)

Highest adjacent (finished) grade next to building (HAG) g)

Lowest adjacent grade at lowest elevation of deck or stairs, including h)

MIA K feet	L met
N/A X feet	met
NIA. X feet	met
101.7X feet	_ met
100.7X feet	met
101.7 X feet	met
99.20 X feet	met
st and lowest NA TUDAT grade in Section D.C.	o and and o set for

ers (Puerto Rico only) ers (Puerto Rico only) ters (Puerto Rico only)

ters (Puerto Rico only) ers (Puerto Rico only)

structural support When B.9 is a depth above grade, it is required to indicate higher SECTION D - SURVEYOR, ENGINEER, OR ARCHITECT CERTIFICATION This certification is to be signed and sealed by a land surveyor, engineer, or architect authorized by law to certify elevation information. I certify that the information on this Certificate represents my best efforts to interpret the data available. I understand that any false statement may be punishable by fine or imprisonment under 18 U.S. Code, Section 1001. Check here if comments are provided on back of form. Were latitude and longitude in Section A provided by a 25405 licensed land surveyor? Yes No No EVERETT M Certifier's Name License Number TRUEBLO CBL OOL Company Name Title AND Irue Boo Addres City State ZIP CSON 4 Telephone 520 Dateg Signature

FEMA Form 81-31, Mar 09

See reverse side for continuation.

Replaces all previous edition

11 PUG 2 AMIO:

IMPORTANT: In these spaces, copy the corresponding inform	mation from Section	n A.	For Insurance Company Use:
Building Street Address (including Apt., Unit, Suite, and/or Bldg. No.) or P. 1140 N. Sandra Rd.		Rom	Policy Number
City Tucson State	Z	ZIP Code 85742	Company NAIC Number
SECTION D - SURVEYOR, ENGINEER,	OR ARCHITECT CI	ERTIFICATION (C	ONTINUED)
copy both sides of this Elevation Certificate for (1) community official, (2)	insurance agent/compa	any, and (3) building	owner.
comments The lowest service equipment (C2.e) is the <u>AC</u> a shest adjacent natural grade is <u>100</u> , <u>00</u> Lowest adjacent n			TFUMP is are bove this elevatio
HE AC UNIT IS LOCATED AT THE			USE, THE WATER
HEATER AND HEAT PUMPARE.		E by his	3 Feer
Signature weith Suelland	Dateg-2-	11	Check here if attachme
SECTION E - BUILDING ELEVATION INFORMATION (SUR	VEY NOT REQUIRE	D) FOR ZONE AC	
 For Zones AO and A (without BFE), complete Items E1-E5. If the Certific and C. For Items E1-E4, use natural grade, if available. Check the meas E1. Provide elevation information for the following and check the appropriate (HAG) and the lowest adjacent grade (LAG). a) Top of bottom floor (including basement, crawlspace) aclosure 	surement used. In Pue priate boxes to show wh	to Rico only, enter m	eters. s above or below the highest adjacent
b) Top of bottom floor (including basement, crawlspace of bottom		et meters r 9 (see pages 8- pve or below	above or below the LAG. 9 of Instructions), the next higher floor
E4. Top of platform of machinery and/or equipment servicir the buildines.E5. Zone AO only: If no flood depth number is available, is the top of the	is	fe meters	
ordinance? Yes No Unknown. The local official must			ine community of the optimized and the
SECTION F - PROPERTY OWNER (OR	OWNER'S REPRES	ENTATIVE) CER	TIFICATION
he property owner or owner's authorized representative who completes S			EMA-issued or community-issued BFI
r Zone AO must sign here. The statements in Sections A, B, and E are of property Owner's or Owner's Authorized Representative's Name	correct to the best of my	/ knowledge.	
Toporty of the of of the of th		Terrer Responses	interesting break in a Datard
ddress	City	State	ZIP Code
ignature	Da	Telep	hone
comments			Acres 5 line of the second
AND DESCRIPTION OF A PARTY OF A P		A part of the second second	Check here if attachm
SECTION G - COMMUN	ITY INFORMATION	(OPTIONAL)	
e local official who is authorized by law or ordinance to administer the con d G of this Elevation Certificate. Complete the applicable item(s) and sign			
The information in Section C was taken from other documentation is authorized by law to certify elevation information. (Indicate the A community official completed Section E for a building located in	source and date of the	elevation data in the	Comments area below.)
 The following information (Items G4-G9) is provided for communil 			ing-isaded bit 2) of 20he AO.
64. Permit Number FPUP# Insurance G5. Date Permit Issued	G6. D	ate Certificate Of Co	mpliance/Occupancy Issued
. This permit has been issued for: New Construction Sub	stantial Improvement	R) gribled of bran al	and information interaction of the
. Elevation of as-built lowest floor (including basement) of the building _	polosion santa	feet meters	(PR) Datum
BFE or (in Zone AO) depth of flooding at the building site		feet meters	
0. Community's design flood elevation		feet meters	(PR) Datum
ocal Official's Name	Title	A set of the set of	n weeks the selfs are to the order show
community Name	Telephone	interfacts of forms	COMPANY AND AND AND AND A
Signature TEREVE J	Date		
Comments	in Million	nell michael	"autor
C. Traves			
antiste can ave actual in the	0 0 11 0 0	1.11 6	Check here if attachm


Replaces all previous editions


Building Photographs

FPUP# Insurance

		Jonunuation Page	3	For Insurance Company Use
Building Street Address (includ 11140 N. Sandra Rd.	Policy Number			
City Tucson	State	AZ	ZIP Code 85742	Company NAIC Number

If submitting more photographs than will fit on the preceding page, affix the additional photographs below. Identify all photographs with: date taken; "Front View" and "Rear View"; and, if required, "Right Side View" and "Left Side View."





FPUP# Insurance

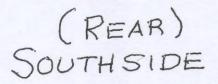
Building Photographs(Four Color Photographs Required)

See Instructions for Item A6.

			For Insurance Company Use:
Building Street Address (includ	Rolicy Number		
11140 N. Sandra Rd.			
City	State	AZ ZIP Code	Company NAIC Number
Tucson	1	85742	

If using the Elevation Certificate to obtain NFIP flood insurance, affix at least Four building photographs below according to the instructions for Item A6. Identify all photographs with: date taken; "Front View" and "Rear View"; and, if required, "Right Side View" and "Left Side View." If submitting more photographs than will fit on this page, use the Continuation Page on the reverse.





Building Photographs Continuation Page

FPUP# Insurance

			For Insurance Company Use:
Building Street Address (includ 11140 N. Sandra Rd.	ling Apt., Unit, Suite, and/or Bldg.	No.) or P.O. Route and Box No.	Policy Number
City Tucson	State A	Z ZIP Code 85742	Company NAIC Number

If submitting more photographs than will fit on the preceding page, affix the additional photographs below. Identify all photographs with: date taken; "Front View" and "Rear View"; and, if required, "Right Side View" and "Left Side View."



