FPUP# 11-304E P 11 CP 04847

U.S. DEPARTMENT OF HOMELAND SECURITY

### **ELEVATION CERTIFICATE**

HM 11/23/11

OMB No. 1660-0008 Expires March 31, 2012

Federal Emergency Management Agency

SECTION A - PROPERTY INFORMATION For insurance Company Use:  A1. Building Owner's Name Timothy Werner  A2. Building Street Address (including Apt., Unit, Suite, and/or Bidg, No.) or P.O. Route and Box No.  City Tucon  State  A2. ZIP Code  85735  A3. Propeny Description (Lot and Block Numbers. Tax Parcel Number, Legal Description, etc.)  Tax Code 209-19026E Township 15 Range 11 Section 17 PTN ES1.74 W935-90 SW4 9.32AC  A4. Building Use (e.g., Residential, Andition, Accessory, etc.)  A5. Entituded Inoquite Lett. 32.119513 Long. 111,249349 Horizontal Datum: NAD 1927 NAD 1983  A6. Attach at least 2 photographs of the building if the Certificate is being used to obtain flood insurance.  A5. For a building with a crawlepace or enclosure(s):  B) Square footoge of crawlepace or enclosure(s):	National Flood Insurance Pr	rogram	Important:	Read the instructions on pa	ages 1-9.		
A2. Building Street Address (including Apt., Unit., Suite, and/or Eldg. No.) or P.O. Route and Box No.  Cloy Tucson  State  X2  ZIP Code  85735  A3. Property Description (List and Block Numbers.) Tax Parcel Number, Legal Description, etc.)  Tax. Code 209-19-026E  A5. Building Use (e.g., Residential, Non-Residential, Addition, Accessory, etc.)  A6. Building Use (e.g., Residential, Non-Residential, Addition, Accessory, etc.)  A7. Building Use (e.g., Residential, Non-Residential, Addition, Accessory, etc.)  A8. Building Use (e.g., Residential, Non-Residential, Addition, Accessory, etc.)  A9. State Total Code 209-19-19-19-19-19-19-19-19-19-19-19-19-19			SECT	ION A - PROPERTY INFORMA	ATION	For Insurance Company Use:	
A2. Building Sireet Address (inclusing Apt, Unit, Suite, and/or Bidg, No.) or P.O. Route and Box No.	A1. Building Owner's Nan	ne Timothy We	erner			Policy Number	
AS. Property Description (Lot and Block Numbers. Tax Parcel Number, Legal Description, etc.)  7ax Code 209-19-026E Township 15 Range 11 Section 17 PTY ES3.74 W935.90 SW4 9.32AC  7ax Code 209-19-026E Township 15 Range 11 Section 17 PTY ES3.74 W935.90 SW4 9.32AC  AS. Bulding Use (e.g. Residential, Non-Readential, Addition, Accessory, etc.) Residentials: Manufactured Home  A5. Lattlude.Inoquitude.Lat., 32.119513  Long		ss (including Apt.,		dg. No.) or P.O. Route and Box No	0.	Company NAIC Number	
Tax Code 299-19-026E Township 15 Range 11 Section 17 PTN E531.74 W935.99 SW4 9.32AC  AB Bullding Leig, Pasilionish, Non-Residential, Addition, Accessory, e), Residential: Manufactured Home  A5 Latthuided, englister, Last 32.119513  Long,111.249349	City Tucson	- FIRE S	ac series	State AZ	reit and record	ZIP Code 85735	
AS. Lathu deal 2 photographs of the building if the Certificate is being used to obtain flood insurance.  AF. Building Diagram Number	Tax Code 209-19-026E	Township	15 Range 11	Section 17 PTN E531.7			
AS. Lathu deal 2 photographs of the building if the Certificate is being used to obtain flood insurance.  AF. Building Diagram Number	A4. Building Use (e.g., Re	sidential, Non-Re	sidential, Addition, Ad	ccessory, etc.) Residential: Ma	anufactured Hon	ne	
A7. Building Diagram Number  A9. For a building with a rawtspace or enclosure(s):  a) Square footage of rawtspace or enclosure(s):  b) No. of permanent flood openings in the crawtspace or enclosure(s) within 1.0 foot above adjacent grade  c) Total net are an flood openings in AB b  c) Total net are an flood openings in AB b  SECTION B - FLOOD INSURANCE RATE MAP (FIRM) INFORMATION  B1. NFIP Community Name & Community Number  B2. County Name  Pima County  B3. State  AZ  B4. MapPrant Number  B5. Suffix  B6. FIRM Infew Reveal of the State of Reveal on Reveal on Reveal of Reveal on Re	A5. Latitude/Longitude: La	at. 32.119513	Lon	g. <u>-111.249349</u>	Horizontal D	atum: NAD 1927 X NAD 1983	
A8. For a building with a crawlepace or enclosure(s) a) Square foctage of crawsopace or enclosure(s) b) No. of permanent flood openings in the crawlepace or enclosure(s) within 1.0 foctabove adjacent grade c) Total net area of flood openings in the crawlepace or 14 d) Engineered flood openings in A8 b d) E			lding if the Certificate	is being used to obtain flood insur	rance.		
a) Square footage of attached garage or enclosure(s) b) No. of permanent flood openings in the crawshaped or enclosure(s) within 1.0 foot above adjacent grade or the part of the part grade or the part of the part grade and to building (LAG)  provided or grade and grade and to building (LAG)  provided or grade and grade and grade and grade and part grade			losure(s):	A9 For a h	ouilding with an attac	ched garage:	
enclosure(s) within 1.0 foot above adjacent grade c) Total net are of flood openings in A8.b d) Engineered flood openings?   Yes   No  SECTION B - FLOOD INSURANCE RATE MAP (FIRM) INFORMATION  B1. NFIP Community Name & Community Number Pima County / 040073  B4. Map/Panel Number   B5. Suffix   B6. FIRM index   B7. FIRM Panel   B8. Flood   B9. Base Flood Elevation(s) (Zone A019) C 2850   K   6716/11   K   6716/11   K   K   C   C   C   C   C   C   C   C					A STATE OF THE PARTY OF THE PAR		
c) Total net area of flood openings in A8.b d) Engineered flood openings in A8.b d) E							
Beginnered flood openings?   Yes   No     SeCTION B - FLOOD INSURANCE RATE MAP (FIRM) INFORMATION							
B1. NFIP Community Name & Community Number   B2. County Name   Pima County   040073			es No				
### County / 040073  ### B4. Map/Panel Number   B5. Suffix   B6. FIRM Index   Date   B7. FIRM Panel   B8. Flood   B9. Base Flood Elevation(s) (Zone AO, use base flood depth)   B9.   B9.	SUBTRESH SER SER	SECT	TION B - FLOOD II	NSURANCE RATE MAP (FIRM	M) INFORMATION	Name and the second second	
Date   Effective/Revised Date   AO, use base flood depth)   AO, use base flood depth   AO, use base	The second secon		lumber	32. County Name Pima Count	ty	B3. State AZ	
Section C - Building elevations are based on:   Construction Drawings'   Section Determined   Construction Drawings'   Section D	B4. Map/Panel Number	B5. Suffix					
B11. Indicate elevation datum used for BFE in Item B9:    NGVD 1929    NAVD 1988    X] Other (Describe)    Highest Adjacent Natural Grade  B12. Is the building located in a Coastal Barrier Resources System (CBRS) area or Otherwise Protected Area (OPA)?    Yes    X] No  Designation Date	04019C 2850	K					
C1. Building elevations are based on:	B12. Is the building located	l in a Coastal Barr A	ier Resources Syster	n (CBRS) area or Otherwise Prote	cted Area (OPA)?	Yes X No	
*A new Elevation Certificate will be required when construction of the building is complete.  C2. Elevations – Zones A1-A30, AE, AH, A (with BFE), VE, V1-V30, V (with BFE), AR, AR/A, AR/AE, AR/A1-A30, AR/AH, AR/AO. Complete Items C2.a-h below according to the building diagram specified in Item A7. Use the same datum as the BFE.  Benchmark Utilized **Margaram specified in Item A7.** Use the same datum as the BFE.  Benchmark Utilized **Margaram specified in Item A7.** Use the same datum as the BFE.  Benchmark Utilized **Margaram specified in Item A7.** Use the same datum as the BFE.  Benchmark Utilized **Margaram specified in Item A7.** Use the same datum as the BFE.  Benchmark Utilized **Margaram specified in Item A7.** Use the same datum as the BFE.  Benchmark Utilized **Margaram specified in Item A7.** Use the same datum as the BFE.  Benchmark Utilized **Margaram specified in Item A7.** Use the same datum as the BFE.  Benchmark Utilized **Margaram specified in Item A7.** Use the same datum as the BFE.  Benchmark Utilized **Margaram specified in Item A7.** Use the same datum as the BFE.  Benchmark Utilized **Margaram specified in Item A7.** Use the same datum as the BFE.  Check the measurement used.  The detail Datum specified in Item A7.** Use the same datum as the BFE.  Check the measurement used.  The detail Datum specified in Item A7.** A Item and the Item A7.		SECTIO	N C - BUILDING E	LEVATION INFORMATION (S	SURVEY REQUIR	RED)	
a) Top of bottom floor (including basement, crawlspace, or enclosure floor) b) Top of the next higher floor c) Bottom of the lowest horizontal structural member (V Zones only) d) Attached garage (top of slab) e) Lowest elevation of machinery or equipment servicing the building (Describe type of equipment and location in Comments) f) Lowest adjacent (finished) grade next to building (LAG) g) Highest adjacent (finished) grade next to building (HAG) h) Lowest adjacent grade at lowest elevation of deck or stairs, including structural support when Bb is a depth above grade, it is required to indicate highest and lowest NATURAL grade in Section D Comments  SECTION D - SURVEYOR, ENGINEER, OR ARCHITECT CERTIFICATION  This certification is to be signed and sealed by a land surveyor, engineer, or architect authorized by law to certify elevation information. I certify that the information on this Certificate represents my best efforts to interpret the data available. I understand that any false statement may be punishable by fine or imprisonment under 18 U.S. Code, Section 1001.  Check here if comments are provided on back of form. Were latitude and longitude in Section A provided by a licensed land surveyor? Yes No  Certifier's Name  Auto A Rhine  City State  Zip Code  Telephone  Autores (Puerto Ricc only)  meters (Puerto Ricc only)  feet meters (Puerto Ricc only)  feet meters (Puerto Ricc only)  meters (Puerto Ricc only)  feet meters (Puerto	*A new Elevation Certif C2. Elevations – Zones A1 below according to the Benchmark Utilized	icate will be required.  -A30, AE, AH, A (in building diagram	red when construction with BFE), VE, V1-V3 specified in Item A7.	n of the building is complete. 50, V (with BFE), AR, AR/A, AR/AE Use the same datum as the BFE.	E, AR/A1-A30, AR/A	H, AR/AO. Complete Items C2.a-h	
b) Top of the next higher floor c) Bottom of the lowest horizontal structural member (V Zones only) d) Attached garage (top of slab) e) Lowest elevation of machinery or equipment servicing the building (Describe type of equipment and location in Comments) f) Lowest adjacent (finished) grade next to building (LAG) g) Highest adjacent (finished) grade next to building (HAG) h) Lowest adjacent grade at lowest elevation of deck or stairs, including structural support when 8-9 is adepth above grade, it required to indicate highest and lowest NATURAL grade in Section D Comments  SECTION D - SURVEYOR, ENGINEER, OR ARCHITECT CERTIFICATION  This certification is to be signed and sealed by a land surveyor, engineer, or architect authorized by law to certify elevation information. I certify that the information on this Certificate represents my best efforts to interpret the data available. I understand that any false statement may be punishable by fine or imprisonment under 18 U.S. Code, Section 1001.    Check here if comments are provided on back of form.   Were latitude and longitude in Section A provided by a licensed land surveyor?   Yes   No      N/A   feet   meters (Puerto Rico only)						ment used.	
c) Bottom of the lowest horizontal structural member (V Zones only) d) Attached garage (top of slab) e) Lowest elevation of machinery or equipment servicing the building (Describe type of equipment and location in Comments) f) Lowest adjacent (finished) grade next to building (LAG) g) Highest adjacent (finished) grade next to building (HAG) h) Lowest adjacent grade at lowest elevation of deck or stairs, including structural support when B.b is a depth above grade, it is required to indicate highest and lowest NATURAL grade in Section D Comments  SECTION D - SURVEYOR, ENGINEER, OR ARCHITECT CERTIFICATION  This certification is to be signed and sealed by a land surveyor, engineer, or architect authorized by law to certify that the information on this Certificate represents my best efforts to interpret the data available. I understand that any false statement may be punishable by fine or imprisonment under 18 U.S. Code, Section 1001.    Check here if comments are provided on back of form. Were latitude and longitude in Section A provided by a licensed land surveyor?   Yes   No      Certifier's Name   ANID A RHINE   License Number   City A 127   UCSON   State   ZIP Code   City A 127   UCSON   City A 127   UCSON	a) Top of bottom floo	or (including baser	ment, crawlspace, or				
d) Attached garage (top of slab) e) Lowest elevation of machinery or equipment servicing the building (Describe type of equipment and location in Comments) f) Lowest adjacent (finished) grade next to building (LAG) g) Highest adjacent (finished) grade next to building (HAG) h) Lowest adjacent grade at lowest elevation of deck or stairs, including structural support When B-9 is a depth above grade, it is required to indicate highest and lowest NATURAL grade in Section D Comments  SECTION D - SURVEYOR, ENGINEER, OR ARCHITECT CERTIFICATION  This certification is to be signed and sealed by a land surveyor, engineer, or architect authorized by law to certify elevation information. I certify that the information on this Certificate represents my best efforts to interpret the data available. I understand that any false statement may be punishable by fine or imprisonment under 18 U.S. Code, Section 1001.    Check here if comments are provided on back of form.   Were latitude and longitude in Section A provided by a licensed land surveyor?   Yes   No    No   Certifier's Name   ANIO A RHINE   Company Name   City A-127   UCSON   City A-							
e) Lowest elevation of machinery or equipment servicing the building (Describe type of equipment and location in Comments)  f) Lowest adjacent (finished) grade next to building (LAG)  g) Highest adjacent (grade at lowest elevation of deck or stairs, including structural support when B.9 is a depth above grade, it is required to indicate highest and lowest NATURAL grade in Section D Comments  SECTION D - SURVEYOR, ENGINEER, OR ARCHITECT CERTIFICATION  This certification is to be signed and sealed by a land surveyor, engineer, or architect authorized by law to certify elevation information. I certify that the information on this Certificate represents my best efforts to interpret the data available. I understand that any false statement may be punishable by fine or imprisonment under 18 U.S. Code, Section 1001.  Check here if comments are provided on back of form.  Were latitude and longitude in Section A provided by a licensed land surveyor? Yes X No  Certifier's Name  ANID A RHING  City State ZIP Code  Signature  Date  Telephone							
(Describe type of equipment and location in Comments)  f) Lowest adjacent (finished) grade next to building (LAG)  g) Highest adjacent (finished) grade next to building (HAG)  h) Lowest adjacent grade at lowest elevation of deck or stairs, including structural support When 8.9 is a depth above grade, it is required to indicate highest and lowest NATURAL grade in Section D Comments  SECTION D - SURVEYOR, ENGINEER, OR ARCHITECT CERTIFICATION  This certification is to be signed and sealed by a land surveyor, engineer, or architect authorized by law to certify elevation information. I certify that the information on this Certificate represents my best efforts to interpret the data available. I understand that any false statement may be punishable by fine or imprisonment under 18 U.S. Code, Section 1001.  Check here if comments are provided on back of form.  Were latitude and longitude in Section A provided by a licensed land surveyor? Yes X No  Certifier's Name  Avid A Rhine  Company Name  Address, 320 N C. Hou Buy STE / SA-127 Tucson  Date  Telephone  Telephone		A STATE OF THE PARTY OF THE PAR	uipment servicing the				
g) Highest adjacent (finished) grade next to building (HAG) h) Lowest adjacent grade at lowest elevation of deck or stairs, including structural support  When B.9 is a depth above grade, it is required to indicate highest and lowest NATURAL grade in Section D Comments  SECTION D - SURVEYOR, ENGINEER, OR ARCHITECT CERTIFICATION  This certification is to be signed and sealed by a land surveyor, engineer, or architect authorized by law to certify elevation information. I certify that the information on this Certificate represents my best efforts to interpret the data available. I understand that any false statement may be punishable by fine or imprisonment under 18 U.S. Code, Section 1001.  Check here if comments are provided on back of form.  Were latitude and longitude in Section A provided by a licensed land surveyor? Yes No  Certifier's Name  Address  City  City  City  City  Date  Telephone  Agriculture  Telephone  Telephone	(Describe type of	equipment and lo	cation in Comments)				
h) Lowest adjacent grade at lowest elevation of deck or stairs, including structural support When B.9 is a depth above grade, it is required to indicate highest and lowest NATURAL grade in Section D Comments  SECTION D - SURVEYOR, ENGINEER, OR ARCHITECT CERTIFICATION  This certification is to be signed and sealed by a land surveyor, engineer, or architect authorized by law to certify elevation information. I certify that the information on this Certificate represents my best efforts to interpret the data available. I understand that any false statement may be punishable by fine or imprisonment under 18 U.S. Code, Section 1001.  Check here if comments are provided on back of form. Were latitude and longitude in Section A provided by a licensed land surveyor? Yes No  Certifier's Name  Auto A Rhine  City State  City State  City State  Date  Telephone  Telephone		, -					
SECTION D - SURVEYOR, ENGINEER, OR ARCHITECT CERTIFICATION  This certification is to be signed and sealed by a land surveyor, engineer, or architect authorized by law to certify elevation information. I certify that the information on this Certificate represents my best efforts to interpret the data available. I understand that any false statement may be punishable by fine or imprisonment under 18 U.S. Code, Section 1001.    Check here if comments are provided on back of form.   Were latitude and longitude in Section A provided by a licensed land surveyor?   Yes   X No    No   Certifier's Name   ANIO A RHINE   License Number   ANIO A RHINE   A							
SECTION D - SURVEYOR, ENGINEER, OR ARCHITECT CERTIFICATION  This certification is to be signed and sealed by a land surveyor, engineer, or architect authorized by law to certify elevation information. I certify that the information on this Certificate represents my best efforts to interpret the data available. I understand that any false statement may be punishable by fine or imprisonment under 18 U.S. Code, Section 1001.  Check here if comments are provided on back of form.  Were latitude and longitude in Section A provided by a licensed land surveyor?  Yes No  Certifier's Name  License Number  Address  City  Company Name  Address  State  ZIP Code  State  ZIP Code  Address  Title  Date  Telephone						ters (Fuerto Rico only)	
information. I certify that the information on this Certificate represents my best efforts to interpret the data available. I understand that any false statement may be punishable by fine or imprisonment under 18 U.S. Code, Section 1001.  Check here if comments are provided on back of form. Were latitude and longitude in Section A provided by a licensed land surveyor? Yes No  Certifier's Name  Auto A Rhine  Company Name  Address  City  City  State  ZIP Code  State  ZIP Code  Signature  Date  Telephone			ON D - SURVEYOR	R, ENGINEER, OR ARCHITEC	T CERTIFICATIO	ON	
Certifier's Name  Avid A Rhing  Company Name  Address  Address  Signature  License Number  AZ  ZIP Code  State  AZ  Signature  Date  Telephone  City  AZ  State  Telephone  Date  Telephone	information. I certify that t I understand that any false	he information on statement may b	this Certificate represe to punishable by fine to the back of form.	sents my best efforts to interpret the or imprisonment under 18 U.S. Co- Were latitude and longitude in Sec	e data available. de, Section 1001. ction A provided by a	STEP PICTY OF PASSO PASS	
Address 7320 N LaCHough STE / St-127, Tucson State AZ ZIP Code State AZ Signature Date Telephone Telephone	Certifier's Name	wio A P		License Number	01530	- AME	
Signature Date Telephone Signature Date Telephone		יייייייןר		ne	7	Street II	
Signature Date Telephone (See 3:31:2013)	Address 732011	" B.	City C4.127	110	ZIP Code	1   PANOTS	
		a pl	Date	Telephone	0.490.20	27 Expires 3:51.2013	

IMPORTANT: In these space	For Insurance Company Use:			
Building Street Address (including A 7162 South Avalon Driv	Apt., Unit, Suite, and/or Bldg. No.) or Fee #2	P.O. Route and Box N	0.	Policy Number
City Tucson	State	AZ	ZIP Code 85735	Company NAIC Number
SECTI	ON D - SURVEYOR, ENGINEER	OR ARCHITECT	CERTIFICATION (C	CONTINUED)
Copy both sides of this Elevation Co	ertificate for (1) community official, (2)	insurance agent/com	ipany, and (3) building	owner.
	ment (C2.e) is the HEAT POMP			is/are above this elevation
ghest adjacent natural grade is		natural grade is		. A the all the second of the
LAWEST STR	SCTURAL MENREE -	102- (21	'ABONE HAN	16)
	10		Latin Barrell	Charles And Charles
Signature	est the	Date	3:2011	Check here if attachmen
SECTION E - BUILDING E	LEVATION INFORMATION (SUF	EVEY NOT REQUIR	RED) FOR ZONE A	O AND ZONE A (WITHOUT BFE)
and C. For Items E1-E4, use nature E1. Provide elevation information grade (HAG) and the lowest and Top of bottom floor (including the control of the contro	ral grade, if available. Check the mea for the following and check the appro- adjacent grade (LAG). ing basement, crawlspace	surement used. In Propriate boxes to show	whether the elevation	is above or below the highest adjacent  above or below the HAG.
<ul> <li>b) Top of bottom floor (including)</li> <li>E2. For Building Diagrams 6-9 with (elevation C2.b in the diagram</li> </ul>	th permanent flood openings ph	in Section A Items of feet meter	A CONTRACTOR OF THE PARTY OF TH	above orbelow the LAG. 8-9 of Instructions), the next higher floor ow the HAG.
E3. Attached garage (top of slab)			Dell te HAG.	Johann or Dhalamata 1140
	and/or equipment servicing the building the number is available, is the top of the	The second secon		above or below the HAG.  the community's floodplain managemen
	Unknown. The local official mu			and dominantly o nodeplant management
SECTI	ON F - PROPERTY OWNER (OF	OWNER'S REPR	ESENTATIVE) CEF	RTIFICATION
Property Owner's or Owner's Author Address	orized Representative's Name	City	State	e ZIP Code
Signature		Da	Tele	phone
Comments	X		The second lines	on ed the spatial regions in the
THE PERSON NAMED AND POST OF THE PERSON NAMED IN COLUMN	A COMMISSION AND ADDRESS OF THE PARTY OF THE	1 1		Полити
Laterac Lines	SECTION G - COMMU	NITY INCORMATIO	ON (OPTIONAL)	Check here if attachme
nd G of this Elevation Certificate. Community of the information in Section is authorized by law to certain the information of	y law or ordinance to administer the c complete the applicable item(s) and si	ommunity's floodplain gn below. Check the on that has been sign e source and date of t in Zone A (without a F	management ordinan measurement used in ed and sealed by a lice the elevation data in th FEMA-issued or comm	ensed surveyor, engineer, or architect whee Comments area below.)
G4. Permit Number FPUP# 11-304E	G5. Date Permit Issued	G6.	Date Certificate Of C	compliance/Occupancy Issued
7. This permit has been issued for	r: New Construction Su	bstantial Improvemen	t and gothern or have	many (contribution) is the later of
	r (including basement) of the building			rs (PR) Datum
B. BFE or (in Zone AO) depth of fl	looding at the building site	A STATE OF THE PARTY OF	feet meter	rs (PR) Datum
0. Community's design flood eleva	ation		feet meter	rs (PR) Datum
ocal Official's Name		Title	AUST STATE OF STATE O	
95/10				TOTAL CONTROL OF THE PARTY OF T
Community Name	DICK BUT SU	Telephon	5	
Signature	CARLE SA	Date	April	F. Acina Tomore
Comments			Congruny Penns	
SELOVANDER 1	The state of the s		The state of the s	
Act Tentrology	1.742 50	ton novi	-TSI-127	outland la lance

## **Building Photographs**

See Instructions for Item A6.

Building Street Address (including Apt., Unit, Suite, and/or Bldg. No.) or P.O. Route and Box No.

Policy Number

Tity Tucson State Az ZIP Code 85735


For Insurance Company Use:

Policy Number

Company NAIC Number

If using the Elevation Certificate to obtain NFIP flood insurance, affix at least two building photographs below according to the instructions for Item A6. Identify all photographs with: date taken; "Front View" and "Rear View"; and, if required, "Right Side View" and "Left Side View." If submitting more photographs than will fit on this page, use the Continuation Page, following.


#### SOUTH FACE




WEST FACE



WEST FACE



**NORTH FACE** 



# Building Photographs Continuation Page

	For Insurance Company Use:
Building Street Address (including Apt., Unit, Suite, and/or Bldg. No.) or P.O. Route and Box No. 7162 South Avalon Drive #2	Policy Number
City Tucson State AZ ZIP Code 85735	¿Company NAIC Number

If submitting more photographs than will fit on the preceding page, affix the additional photographs below. Identify all photographs with: date taken; "Front View" and "Rear View"; and, if required, "Right Side View" and "Left Side View."

#### **EAST FACE**



EAST & SOUTH FACE

