U.S. DEPARTMENT OF HOMELAND SECURITY

ELEVATION CERTIFICATE

OMB No. 1660-0008 Expires March 31, 2012

Replaces all previous editions

Federal Emergency Management Agency National Flood Insurance Program

Important: Read the instructions on pages 1-9.

W.
3
230
5 -0-

	7-30-7-3		SECT	ION A - PRO	PERTY IN	FORMAT	ION	For Insurance	e Company Use:
A1. B	uilding Owner's Name	Bob Bauman					A. C. Company	Policy Numb	er
	uilding Street Address		Unit Suite and/or P	Ida No \ or P () Poute and	d Boy No		Company NA	AIC Number
2755 V	W. Gymkhana Way			lug. 140.) of F.C	7. Noute and	DOX 140.			
С	ity Tucson State	AZ ZIP Code	85742						
	roperty Description (Lode: 224-42-0200	ot and Block Nur Township 12 Sou		umber, Legal D Section 16	escription, e	etc.)			
A4. B A5. Li A6. A A7. B A8. Fe a) b)	uilding Use (e.g., Res atitude/Longitude: Lat ttach at least 2 photog uilding Diagram Numi or a building with a cr) Square footage of () No. of permanent fi enclosure(s) within) Total net area of flo	idential, Non-Re . 32.392022 Lo graphs of the buil ber 1A awlspace or enclorawlspace or en	sidential, Addition, Ang111.026572 Iding if the Certificate losure(s): Iclosure(s) the crawlspace or idjacent grade	ccessory, etc.)	to obtain flo	For a built a) Squar b) No. of within c) Total	Horizontal Datum ce. ding with an atta re footage of atta permanent floo 1.0 foot above net area of flood	ached garage: ached garage id openings in the adjacent grade d openings in A9.	768 sq ft e attached garage 0 b 0 sq in
ď) Engineered flood o	penings?	☐ Yes No		e incom	d) Engin	eered flood ope	enings?	Yes No
	79 17	SECT	TION B - FLOOD	NSURANCE	RATE MA	P (FIRM)	INFORMATIC	N	
	FIP Community Name County / 040073	& Community N	lumber	B2. County Na Pima County	me			B3. State AZ	
	Map/Panel Number 04019C 1070	B5. Suffix L	B6. FIRM Index Date 6/16/11		FIRM Pane e/Revised [6/16/11	S	B8. Flood Zone(s) X		lood Elevation(s) (Zone e base flood depth) 0.5
A	uilding elevations are I	based on: cate will be requi		awings on of the building	☐ Building is comple	ng Under C	onstruction*	⊠ Finished	Construction
	evations – Zones A1- low according to the t						R/A1-A30, AR/	AH, AR/AO. Cor	nplete Items C2.a-h
	enchmark Utilized Hig	0 0			datam, do t				
	onversion/Comments								
						Ch	eck the measur	ement used.	7.5
a)	Top of bottom floor	(including baser	ment, crawlspace, or	enclosure floor	101.7		meters (Pue		
b)	Top of the next hig				<u>101.8</u>		meters (Pue		
c)			ctural member (V Zo	nes only)	NA.		meters (Pu		
d) e)	Attached garage (to		quipment servicing the	o building	<u>101.8</u>		meters (Pu		
C)			cation in Comments)		<u>101</u> . <u>5</u>	⊠ leer	meters (Pu	ento Rico only)	
f)	Lowest adjacent (fi	nished) grade ne	ext to building (LAG)		101.0		meters (Pue	erto Rico only)	
g)	Highest adjacent (f	inished) grade n	ext to building (HAG)		<u>101.5</u>		meters (Pue	erto Rico only)	
h)	Lowest adjacent gr structural support	ade at lowest ele	evation of deck or sta	airs, including	<u>NA</u>	☐ feet	meters (Pue	erto Rico only)	
			ON D - SURVEYO					Company of the compan	1 1
inform	ertification is to be signation. I certify that the erstand that any false	e information on	this Certificate repre	sents my best	efforts to int	erpret the	data available.	de	419
⊠ CI	heck here if comment	s are provided o	n back of form.	Were latitude licensed land	-	de in Section	n A provided by	1/14	ED LAND SUR
Certifi	er's Name Todd Hout				License N	lumber AZ	RLS 35543	- BESS	35543 3 2
Title !	Reg. Land Surveyor		Company Name	Polaris Land Su	ırveying, Jo	b N o. 1115	8		TODD A. HOUT
Addre	ss 3528 N. Flowing	Wells / /	City Tucson		State AZ		ZIP Code 8570	05	Soned 3-C
Signat	ture data	. Four	Date	3-12-13	Telephon	e 520-322	-6400	N. S.	PONA USA

IMPORTANT: In these spaces	, copy the corresponding info	ormation from Section	n A.	For Insurance Company Use:
Building Street Address (including A 2755 W. Gymkhana Way	pt., Unit, Suite, and/or Bldg. No.) or	P.O. Route and Box No.	on the last	Policy Number
City Tucson State AZ ZIP Code	85742	1820099, 2000		Company NAIC Number
SECTIO	ON D - SURVEYOR, ENGINEER	R, OR ARCHITECT CE	RTIFICATION (CONT	INUED)
Copy both sides of this Elevation Ce	rtificate for (1) community official, (2	2) insurance agent/compa	any, and (3) building owne	r.
Comments A8) No crawl space; C2 Lowest machinery servicing the build elevations); C2h) No deck or stairs		acent Natural Grade = 97.	2; C2g) Highest Adjacent	loes not apply, not a "V Zone"; C2e) Natural Grade = 100.00 (basis of
Signature Signature	As wall	Date 3-1	2-13	□ Check here if attachments
SECTION E - BUILDING EL	EVATION INFORMATION (SU	RVEY NOT REQUIRE	D) FOR ZONE AO AN	
 b) Top of bottom floor (including E2. For Building Diagrams 6-9 with (elevation C2.b in the diagram E3. Attached garage (top of slab) E4. Top of platform of machinery at E5. Zone AO only: If no flood depordinance? Yes No 	djacent grade (LAG). ng basement, crawlspace, or enclosing basement, crawlspace, or enclosing basement flood openings provide its) of the building is feet n and/or equipment servicing the building is the top of Unknown. The local official minimum transfer is available, is the top of Unknown.	sure) issure) issure) issure) issure in Section A Items 8 are left in Meters in M	feet meters all feet meters all door 9 (see pages 8-9 of labove or below the Hoelow the HAG. feet meters above in accordance with the coin Section G.	ove or ☐ below the HAG. bove or ☐ below the LAG. instructions), the next higher floor AG. e or ☐ below the HAG. community's floodplain management
SECTIO	ON F - PROPERTY OWNER (O	R OWNER'S REPRES	SENTATIVE) CERTIFIC	CATION
The property owner or owner's author Zone AO must sign here. The state Property Owner's or Owner's Author	atements in Sections A, B, and E ar	e correct to the best of m	y knowledge.	
Address		City	State	ZIP Code
Signature	Line See Act Machine	Date	Telephone	
Comments				
	Hall camp rever 24M Am			☐ Check here if attachmer
	SECTION G - COMM	UNITY INFORMATION	(OPTIONAL)	
is authorized by law to certification. A community official complements of the following information (I	omplete the applicable item(s) and C was taken from other documenta ify elevation information. (Indicate to eted Section E for a building located tems G4-G9) is provided for comm	sign below. Check the m tion that has been signed the source and date of the d in Zone A (without a FE unity floodplain managem	easurement used in Items and sealed by a licensed e elevation data in the Cor MA-issued or community- ent purposes.	surveyor, engineer, or architect who nments area below.) issued BFE) or Zone AO.
G4. Permit Number	G5. Date Permit Issued	G6. L	Date Certificate Of Compli	ance/Occupancy Issued
G7. This permit has been issued for G8. Elevation of as-built lowest floor G9. BFE or (in Zone AO) depth of floor G10. Community's design flood elevations	(including basement) of the building odding at the building site:	feet	nt meters (PR) Datum meters (PR) Datum meters (PR) Datum meters (PR) Datum	
Local Official's Name	of the research of the second	Title	it of the section is to	Carry of the Samuel Control of the
Community Name	PROPERTY OF THE PARTY OF THE PA	Telephone	Environment Supply 1 - 20	Register (2009) No. 2007
Signature	New York Constitution of the Constitution of t	Date		TO THE PARTY
Comments		estern barren	ers Aspession	The second state of the second
1,353	4 4 7 3 10 700	8-12-13	in the second	Check here if attachme
A CONTRACTOR OF THE PARTY OF TH				

Building Photographs

See Instructions for Item A6.

For Insurance Company Use:

Building Street Address (including Apt., Unit, Suite, and/or Bldg. No.) or P.O. Route and Box No. 2755 W. Gymkhana Way


Policy Number

City Tucson State AZ ZIP Code 85742


Company NAIC Number

If using the Elevation Certificate to obtain NFIP flood insurance, affix at least two building photographs below according to the instructions for Item A6. Identify all photographs with: date taken; "Front View" and "Rear View"; and, if required, "Right Side View" and "Left Side View." If submitting more photographs than will fit on this page, use the Continuation Page on the reverse.

Front View



Left Side View



Building Photographs

Continuation Page

Building Street Address (including Apt., Unit, Suite, and/or Bldg. No.) or P.O. Route and Box No.

Policy Number


Policy Number

City Tucson State AZ ZIP Code 85742

Company NAIC Number

If submitting more photographs than will fit on the preceding page, affix the additional photographs below. Identify all photographs with: date taken; "Front View" and "Rear View"; and, if required, "Right Side View" and "Left Side View."

Rear View



Right Side View

